

Town Council Work Session 5:45 pm – Conference Room

Town Council Packet July 13, 2021 @ 7:00pm





GUIDELINES FOR PUBLIC INPUT

Public Input is a vital and important portion of every meeting and will be permitted throughout the meeting, but according to the following guidelines:

- a. Public input is allowed during the Agenda identified <u>Public Input</u> and <u>Public</u>
 <u>Hearing</u> portion of the meeting.
 - i. If you would like to address the meeting during the appropriate times, please raise your hand and when called upon you will be asked to come to the podium. *Announce your name* so that your statements can be adequately captured in the meeting minutes.
 - ii. Please keep your comments to 3-5 minutes as others may want to participate throughout the meeting and to insure that the subject does not drift.
- b. Throughout the meeting agenda calls for public input will be made, generally pertaining to specific action items. Please follow the same format as above.
- c. At the conclusion of the meeting, if the meeting chair believes additional public comment is necessary, the floor will be open.

We hope that this guideline will improve the effectiveness and order of the Town's Public Meetings. It is the intent of your publicly elected officials to stay open to your feelings on a variety of issues.

Thank you, Rangely Mayor

1



Work Session 5:45 pm – Gas Purchasing and Trustee applicant Interviews.

Town of Rangely

July 13, 2021 - 7:00pm

Agenda

Rangely Board of Trustees (Town Council)
ANDY SHAFFER, Mayor

TREY ROBIE, MAYOR PROTEM
VACANT
LUKE GEER, TRUSTEE

TIM WEBBER, TRUSTEE
ALISA GRANGER, TRUSTEE
KEELY ELLIS, TRUSTEE

- 1. Call to Order
- 2. Roll Call
- 3. Invocation
- 4. Pledge of Allegiance
- 5. Minutes of Meeting
 - a. Discussion and Action to approve the minutes of June 22, 2021.
- 6. Petitions and Public Input
 - a. Trisha Hedin, Grand County Utah Commissioner Book Cliffs Highway Project
- 7. Changes to the Agenda
- 8. Public Hearings 7:20pm
 - **a.** FIRST Public Hearing for Ordinance 696 (2021) an ordinance enacting new sections, within Title 2, requiring at least 80% attendance by the Mayor and Board Members at all regular and special meetings.
- 9. Committee/Board Meetings
- **10.** RBC Commissioner Reports
- 11. Council Reports
- 12. Supervisor Reports See Attached
 - a. Jeff Lebleu
- 13. Reports from Officers Town Manager Update
- 14. Old Business

15. New Business

- a. Discussion and action to approve the Lot Line adjustment of lots 5A and 5B of the resubdivision Lot 5 of the Redwood Estates resubdivision, Sec 2, T1N, R102W of the 6th pm, Town of Rangely, Rio Blanco County, Colorado
- b. Discussion and action to approve the June 2021 Check register
- c. Discussion and action to approve the Operator Agreement between Chevron and The Town of Rangely concerning Chevron's Potable Water Distribution System Services
- d. Discussion and action to approve the submission of a Grant Request to Rio Blanco County for a Microwave Connection to Mellon Hill for Rangely Dispatch to the State System, providing redundancy for the Rio Blanco County Sherriff Dispatch Center in the amount of \$17,000

16. Informational Items

- a. Colorado Mountain Splash- In July 17th
- b. Rangely Library Reading Carnival July 27th
- c. Veteran Mobile Medical Unit Adding Stops in Rangely
- d. Great Basin Management Team Certificate of Appreciation
- e. Congressional Preliminary Redistricting Map
- f. RBC Covid Updates
- g. APGA Safety Award Rangely Gas Department
- h. Congressionally Directed Spending Grant Status
- i. DOLA Northwest Regional Manager Announcement
- j. RBC Conservancy Letter CWCB Co Drought Contingency Plan Demand Management
- k. Rangely District Hospital North Park Project

17. Board Vacancies

- a. Planning and Zoning Board Vacancy
- b. Community Garden Board Vacancy's

18. Scheduled Announcements

- a. Community Outreach meeting is scheduled for July 8, 2021 at 6:00 pm.
- b. Giant Step Preschool Board meeting is scheduled for July 8, 2021 at 6:00 pm
- c. Rangely District Library Board meeting is scheduled for July 12, 2021 at 5:00 pm
- d. Western Rio Blanco Park & Recreation District Board meeting is scheduled for July 12, 2021 at 7:00 pm
- e. RDA/RDC Board meeting is scheduled for July 15, 2021 at 7:30 am
- f. Rangely Chamber of Commerce Board meeting is scheduled for July 15, 2021 at 12:00 noon
- g. Rural Fire Protection District Board meeting is scheduled for July 19, 2021 at 7:00 pm
- h. Rangely Junior College District Board meeting is scheduled for July 20, 2021 at 12:00 noon
- Rio Blanco County Commissioners Board meeting is scheduled for July 20, 2021 at 11:00 am

- j. Rangely School District Board meeting has been scheduled for July 20, 2021 at 6:15 pm
- k. Rio Blanco Water Conservancy District Board meeting is scheduled for July 28, 2021 at 6:00 pm
- I. Rangely District Hospital board meeting is scheduled for July 29, 2021 at 6:00 pm
- m. Planning and Zoning meeting is scheduled for the January, 2022 at 9:30 am

19. Adjournment

5 – Minutes



Town of Rangely

June 22, 2021 - 7:00pm

Minutes

Rangely Board of Trustees (Town Council)
ANDY SHAFFER, Mayor

TREY ROBIE, MAYOR PROTEM VACANT
LUKE GEER, TRUSTEE

TIM WEBBER, TRUSTEE
ALISA GRANGER, TRUSTEE
KEELY ELLIS, TRUSTEE

- **1.** Call to Order 7:00pm
- **2. Roll Call** Andy Shaffer, Trey Robie, Tim Webber, Alisa Granger, and Keely Ellis present. Luke Geer present via phone.
- 3. Invocation Led by Tim Webber
- 4. Pledge of Allegiance Led by Lisa Piering
- 5. Minutes of Meeting
 - a. Discussion and Action to approve the minutes of June 8, 2021. Motion made by Tim Webber to approve the minutes of June 8, 2021, second by Alisa Granger. Motion passed
- 6. Petitions and Public Input None
- 7. Changes to the Agenda Add Don Reed to Supervisor Report to update water/drought conditions.
- 8. Public Hearings 7:10pm None
- **9.** Committee/Board Meetings RDA/RDC met on June 10th. Most of the meeting was giving updates including bike paths and façade grants thru Main Street. Planning and Zoning held their bi-annual meeting and noted ongoing building permits. They are also looking for board members. There will be Raw Water meeting scheduled soon.
- 10. RBC Commissioner Reports No updates to report
- **11.** Council Reports One applicant for Town Council so far. Also working on the Ordinance for Town Council attendance.
- 12. Supervisor Reports See Attached
 - a. Kelli Neiberger Kelli reported that gas usage in 2021 has been higher. She also reported that there was a leak found on the Town of Rangely's pipe with Williams and was shut down for 2 days to make the repairs. All periodic meter changes from 2020 have been completed. Operator training has been completed also. New meter reading equipment will be arriving and Itron will be providing training. Kelli stated that there should be some discussion at looking at options for future gas purchases.

- b. Don Reed Don was present to update the council on the water/drought situation. He indicated that the river is dropping. Don stated that after looking at historical data we are not as bad as in 2002. He stated that we could draw from the reservoir to provide water to the Town. Don stated that they would have to work with Chevron.
- 13. Reports from Officers Town Manager Update Lisa reported that there was a meeting with Incident Command held to give an update on the Oil Springs Fire. Lisa stated that fire hydrants have been setup for them to pull from. They have their own Media people that will be giving constant updates. Stage 2 Fire Restrictions will go into effect June 25th. Public Works is staying busy with projects. Code Enforcement will be hitting more of Main Street to get the weeds cleaned up. Jon continues to fog the mosquitos and will continue to do so. Coulter Aviation still has not received materials for aerial spraying. The police department will have 2 new dispatchers starting. Officer Hilton will start training with Niko, the new K-9. Andy Shaffer stated that fire restriction are followed by what Rio Blanco County sets.

14. Old Business

15. New Business

- a. Discussion and action to approve the 2020 Audited Financial Statements as presented by Colorado CPA Services, PC Marlo Coates with ColoCPA was present and gave an overview of the audit. Marlo reviewed all funds, did a financial highlight, gave statement of net positions, statement of activities, and the balance sheet. Motion made by Trey Robie to approve the 2020 Audited Financial Statements as presented by Colorado CPA Services, PC, second by Alisa Granger. Motion passed
- b. Discussion and action to approve the May 2021 Financial Summary Lisa indicated that a partial amount from ARP Funds have been received. She will reach out to businesses to see if they need any help. Motion made by Tim Webber to approve the May 2021 Financial Summary, second by Keely Ellis. Luke Geer abstained. Motion passed
- c. Discussion and action to approve a Main Street Grant for Rangely District Hospital for improvements to North Park in the amounts of \$142,687 with RDA/RDC acting as fiscal agent. – Lisa indicated that Kyle Wren came to the RDA/RDC to ask for this grant as they would like to make the old hospital lot a walking park. Motion made by Trey Robie to approve a Main Street Grant for Rangely District Hospital for improvements to North Park in the amount of \$142,687 with RDA/RDC acting as fiscal agent, second by Alisa Granger. Motion passed
- d. Discussion and action to approve continued representation by WRLG Coalition by Garfield County on behalf of the Town of Rangely's Oil & Gas Interests. Motion made by Luke Geer to approve continued representation by WRLG Coalition by Garfield County on behalf of the Town of Rangely's Oil & Gas Interests, second by Alisa Granger. Motion passed

16. Informational Items

- a. RBC Fire Restrictions Effective June 18th, 2021
- b. RBC Covid Update
- c. Freedom Walk June 24, 6pm Veterans Park
- d. WEROCKLIVE Rock Crawling Competition June 26th-27th 10am

17. Board Vacancies

- a. Planning and Zoning Board Vacancy
- b. Community Garden Board Vacancy's

18. Scheduled Announcements

- a. Community Outreach meeting is scheduled for June 7, 2021 was cancelled.
- b. Giant Step Preschool Board meeting is scheduled for June 10, 2021 at 6:00 pm
- c. Rangely District Library Board meeting is scheduled for June 14, 2021 at 5:00 pm
- d. Western Rio Blanco Park & Recreation District Board meeting is scheduled for June 14, 2021 at 7:00 pm
- e. Planning and Zoning meeting is scheduled for the June 15th, 2021 at 9:30 am
- f. Rangely Junior College District Board meeting is scheduled for June 15, 2021 at 12:00 noon
- g. Rio Blanco County Commissioners Board meeting is scheduled for June 15, 2021 at 11:00 am
- h. Rangely School District Board meeting has been scheduled for June 15, 2021 at 6:15 pm
- i. RDA/RDC Board meeting cancelled for June 17, 2021 at 7:30 am
- j. Rangely Chamber of Commerce Board meeting is scheduled for June 17, 2021 at 12:00 noon
- k. Rural Fire Protection District Board meeting is scheduled for June 21, 2021 at 7:00 pm
- I. Rangely District Hospital board meeting is scheduled for June 24, 2021 at 6:00 pm
- m. Rio Blanco Water Conservancy District Board meeting is scheduled for June 30, 2021 at 6:00 pm

19. Adjournment – 8:02pm

ATTEST:	RANGELY TOWN COUNCIL
Marybel Cox, Clerk	Andy Shaffer, Mayor

7 – Petition and Public Input

Eastern Utah Regional Connection (aka Book Cliffs Highway)

Trisha Hedin
Grand County Commissioner
Grand County, Utah



Proposal

- Seven County Infrastructure Coalition (SCIC)
- Completion of Seep Ridge Road via Grand County along the Divide and down East Canyon
- 35 miles of highway
- Cost projections ranging from 200-400 million
- Funding via Biden's Covid and/or infrastructure packages



SCIC Objectives

- Fill the need for a developed transportation corridor from the Uinta Basin to I-70
- Unpaved roads of Hay and East Canyons are insufficient to support the people and products that could be moved through the Book Cliffs
- Existing roads are dangerous and/or impassable in the winter
- The existing travel corridors through Dinosaur/Rangely and Duchesne/Helper are miles longer than the proposed route
- This highway would provide a more direct route for tourism that moves from Yellowstone to Flaming Gorge, Dinosaur National Monument to the Mighty Five in Southern Utah

Detriments to Utah

- Taxpayers' dollars (Grand and statewide) going to an infrastructure project that is unwanted and irrelevant
- Grand County, although being told we will not be saddled with construction or maintenance costs, will be spending monies on enforcement, search and rescue and maintenance on county B roads
- Wildlife (habitat fragmentation, invasive species/plant, increased poaching, increased roadkill)
- Lee and Deb Elmgreen that live at the mouth of East and Hay Canyons will lose a portion of their ranch via

imminent domain

Detriments to Dinosaur & Rangely

- In building this highway, the Eastern Utah Regional Connection will bypass the existing travel corridors
- These travel corridors are vital to the economic diversity of communities on the west side of this proposal such as Duchesne, Helper, Price and Green River and on east side, Dinosaur and Rangely
- The north side of the Book Cliffs has historically been supported by extractive industries; however, tourism is becoming more prominent and thus can be a key component to the livelihoods of such communities



Stopping the Proposal

- Contact your local and regional press for exposure of the issue
- Contact the Governor of Colorado Governor of Utah
- Contact your state representatives
- Join the Rural Utah Project in opposition
- Contact the Seven County Infrastructure Coalition and ask to speak at their next public meeting in opposition -Co-Chairs are Brad Horrocks (Uintah County Commissioner) and Lynn Sitterud (Emery County Commissioner)

8 – Public Hearings



Ordinance 696 (2021)

AN ORDINANCE ENACTING NEW SECTIONS, WITHIN TITLE 2 REQUIRING AT LEAST 80 % ATTENDANCE BY THE MAYOR AND BOARD MEMBERS AT ALL REGULAR AND SPECIAL MEETINGS

WHEREAS, the Board of Trustees of the Town of Rangely ("Council") determined to schedule a public hearing to obtain public input about requiring minimum attendance for the mayor and members of the board of trustees; and

WHEREAS, public hearings were held on July 13, 2021, and August 10, 2021 by the Council at the Rangely Town Hall with public notice thereof having been given in the Rio Blanco Herald Times newspaper on July 8th, 2021 and August 5th, 2021; and

WHEREAS, while the board of trustees understands the time constrains and sacrifices made by the mayor and trustees in order to serve as mayor and/or trustees, the reality is also that without presence at regular and special board meetings, citizens' opportunities to have input to the council in open sessions is curtailed, Town staff are limited in being able to fully understand the policy guidance of the board when not all members are present, and the burden of decision-making can unfairly fall on those attending meetings; and

WHEREAS, the effective operation of the board depends on the regular attendance of the mayor and each board member; and

WHEREAS, effective September 10, 2021, attendance of the mayor and members of the Town board of trustees at regular and special meetings will be regulated by these provisions of the Rangely Municipal Code; and

WHEREAS, the Council has duly considered the input given at such hearings by the public; and,

WHEREAS, based on the testimony received, the advice of Town staff and the experience of members of the Council.

NOW, THEREFORE, BE IT ORDAINED BY THE BOARD OF TRUSTEES OF THE TOWN OF RANGELY, COLORADO:

1. For most efficient and fair process of governance by the Board, and for the reasons stated above, and thus for the general health, welfare and safety of the citizens, the Town staff and members of the board of trustees the BOARD FINDS AND DETERMINES that the members of the board of trustees, including the mayor, in order to govern effectively, must meet certain specified attendance minimums, as set forth below.

2. A new section 2.08.035, titled "Mayoral Attendance Requirements" is hereby adopted, to read:

- A. Each calendar year and each twelve consecutive months, the mayor is required to attend no less than eighty percent (80%) of all regular and special meetings, and the mayor shall be required to miss no more than two consecutive regular or special meetings.
- B. Pursuant to C.R.S. 31-4-307, by a majority vote of all members of the board of trustees, a mayor may be removed from office, including for violation of the preceding subsection 2.08.035 A.
- C. The Town Clerk shall notify all members of the board, including the mayor, when her or his records show a violation of RMC 2.08.035 A.
- D. Upon receipt of such a notice from the Town Clerk, the mayor or any member of the board of trustees shall schedule for the next available regular meeting the question of whether or not the mayor shall be removed from his/her office for violation of RMC 2.08.035 A..
- E. The said notice from the Town Clerk shall be deemed to be the 'charge' referred to in C.R.S. 31-4-307.
- F. The board shall not vote to remove a mayor until the mayor has had an opportunity to be heard on the question.
- G. Notwithstanding any contrary provision in this section, the board of trustees may authorize absences of the mayor, in the board's discretion.

3. A new section 2.08.025, titled "Trustee Attendance Requirements" is hereby adopted, to read:

- A. Each calendar year and each twelve consecutive months, each member of the board of trustees is required to attend no less than eighty percent (80%) of all regular and special meetings, and each trustee shall be required to miss no more than two consecutive regular or special meetings.
- B. Pursuant to C.R.S. 31-4-307, by a majority vote of all members of the board of trustees, a board member may be removed from office, including for violation of the preceding subsection 2.08.025 A.
- C. The Town Clerk shall notify all members of the board, including the mayor, when her or his records show a violation of RMC 2.08.025 A.
- D. Upon receipt of such a notice from the Town Clerk, the mayor or any member of the board of trustees shall schedule for the next available regular meeting the question of whether or not the subject board member shall be removed from his/her office for violation of RMC 2.08.025 A.
- E. The said notice from the Town Clerk shall be deemed to be the 'charge' referred to in C.R.S. 31-4-307.
- F. The board shall not vote to remove a board member until the subject board member has had an opportunity to be heard on the question.
- G. Notwithstanding any contrary provision in this section, the board of trustees may authorize absences of any board member, in the board's discretion.

4. The following provisions are also hereby adopted:

- A. If any part of this ordinance is invalidated for any reason, it shall not affect the validity of the remaining portions of this ordinance.
- B. This ordinance shall be effective thirty (30) days after publication following final passage.

-End of text of Ordinance-

The said Board of Trustees, also known as the Town Council, hereby deems it appropriate to publish the title of this ordinance which summarizes the ordinance and hereby gives notice that the entire text is available for public inspection and acquisition in the office of the Town Clerk.

INTRODUCED, READ BY TITLE, APPROVED AND ORDERED PUBLISHED ON FIRST READING AT ITS REGULAR MEETING THIS 13th DAY OF JULY 2021 BY THE TOWN COUNCIL OF THE TOWN OF RANGELY, COLORADO.

Attest:	Andy Shaffer, Mayor
Marybel Cox, Town Clerk	
INTRODUCED, READ BY TITLE, PASSEI SECOND READING AFTER PUBLIC HEA 10^{TH} DAY OF AUGUST 2021, BY THE TO RANGELY, COLORADO.	RING AT ITS REGULAR MEETING THIS
Attest:	Andy Shaffer, Mayor
Marybel Cox, Town Clerk	

- 9 Committee Meeting
- 10 Report from RBC Commissioners
- 11 Report from Council
- 12 Reports from Supervisors

June 2021 - Supervisor Reports

POLICE DEPARTMENT — SUBMITTED BY POLICE CHIEF, TIRYNN HAMBLIN

Project status/Current Issues

Communication Division:

- 1946 calls for service through the communication center
- **134** calls for 9-1-1 services
- **22** 9-1-1 misdials/ Hang ups

Patrol Division:

- 300 incident calls for various crimes occurring or occurred
- 46 cases 22– traffic contacts 232- incidents
- Responded to 5 alarm(s)
- 13 animal control calls for service
- 87 calls for service to assist other agencies, 20 ambulance, 18– fire department, 27 sheriff, 7 -CSP, and 15others.
- Citizens Assist **76** incidents for vin inspections, civil stand-by's and others.
- Property crimes **17** theft from building, possession/receiving stolen property, fraud, misc. thefts, lost/found property, missing person, vandalism.
- Crimes against person 29- Disturbances/disorderly, domestic violence, harassment, suspicious person complaints.
- Sex Offender Registration- 2
- Missing Person(s)- 1
- Juvenile 0
- Unattended death- 0
- 5- Arrests, 5- booked into the Rio Blanco County Jail
- Traffic contacts 22 traffic contacts, 1-accident(s), 1- citation(s), 21- warnings, 13 of the traffic contacts were citizens of Rangely.

Personnel Issues:

- Officer Hughes returned to work.
- Officer Millard started his FTO.
- Dispatcher Duke and Dispatcher Smith started their training.
- Sgt. Garner returned from the POST refresher academy and started patrolling.

Notable issues:

- Officer's completed University of Arkansas Sexual Assault Investigator classes online.
- Officer Hilton completed ARIDE in Grand Junction.
- Assisted with the Rangely Road Rally parade.
- Officer Hilton attended Rifle Instructor School in Glenwood Springs.
- All patrol vehicles had their radars certified.
- Officer Hilton attended a "Drugged driving" class in Steamboat Springs.
- The Communication Center was prepped for the radio install in August.
- The new patrol vehicle was picked up.
- Officer Hughes attended radar certification in Dinosaur.
- Chief Hambling attended the Colorado's Association Chiefs of Police in Keystone.
- Assisted with the 2nd Annual Freedom March.

.

GAS DEPARTMENT/Building & Grounds – SUBMITTED BY KELLI NEIBERGER

Project status/Current Issues:

- Meter Reading, get reads off large meters, go over reports and meter proof, make corrections, reprogram meters, final meter proof, recheck proof after gas rate calculated – make final changes.
- Gas usages and rate for May
- Weekly charts, pressures, odorant check
- Leak Calls 2
- Customer Calls 1
- Carbon Monoxide tests 0
- Locates for June 45
- Work Orders 19
- NPSO (Non-payment shut-offs) shut 2 customers off middle of month. Two more customers went off later after promised payment was not received.
- Williams pipeline had to shut the natural gas feed down to the Town in order to make repairs on the 4" steel line. During this process, Williams hired a compressed natural gas truck that provided gas to the Town while repairs were made. Our odorization system was shut down for nearly two days and brought back online when gas was restored to the 4" feed. The process went smoothly.
- Periodic Meter Changes we have completed about 70% of these for 2021.
- Periodic monitoring of Border Station
- Purchasing we continue to purchase necessities but are being careful not to spend unnecessarily.
- Checks on construction crews working in Town.
- Call schedule July 2021
- Average low temperature May
- Mapping and paperwork
- Operator qualification training paperwork
- Update and finalize Distribution Integrity Management Plan
- Leak Surveys
 - Schools, Churches and Public Buildings
 - o Aldyl-A pipe in system
 - Mechanical Fittings
 - Other areas of concern
 - Section 2 of Town Residences are required to be leak surveyed every 5 years. The Town is divided into 5 sections. This year we leak surveyed section 2. This way we can get the survey done every 5 years without having to survey all the residences in a single year which would be very time consuming.
- Test and paint gas meters
- Install sprinkler system for Main St. project in front of Town Hall.
- Put the flowers out on Main St.
- Repairs to roof of shed at Gas Dept.
- General work orders and maintenance at Town Hall and White River Village
- Repairs, and maintenance on apartments at White River Village
- Automatic door opener is broken at the West entrance of Town Hall. The replacement parts have been ordered but will take three weeks to ship due to lack of production during COVID.

- Sanitize surfaces at shop and in office.
- Trim trees
- Weeding and mowing
- Clean shop

Personnel Issues/Events: None

Notable Issues/Events:

- Town employees did their annual Highway Clean up on 6/29/21.
- Safety Committee Meeting 6/24/21

Public Works-Submitted by Jeff LeBleu

Project status/Current Issues:

Crew Activities:

- Shop maintenance
- Cut weeds
- Sweep streets
- Water leak at the sewer plant
- Fix flags
- Remove section of curb and gutter
- Move flower boxes to front of City Hall
- Clean and grease equipment
- Clean office
- Take mower off tractor and send tractor to Grand Junction for repairs
- Spray weeds
- Utility locates
- Get ac unit running at the animal shelter
- Clean up dirt piles behind maintenance building
- Expose 8" water line on La Mesa for engineer
- Take down flags and have them cleaned
- Remove road base in courtyard
- Send two trucks to Grand Junction for Mesa magic for the courtyard
- Replace pump on flower truck
- Put mesa magic in courtyard and level out
- Dig out and clean drainage ditches
- Pull curb gutter and cement slab at White River Village
- Put up flags
- Pick up trash on Highway 64
- Haul skid steer to Grand Junction for repairs
- Order roller pump for weed sprayer
- Haul road base to shop for stockpile

Personnel issues:

Notable Issues/events:

Water/Wastewater – Submitted by Donald Reed

Project status/Current Issues:

Water Treatment Plant:

General note. The Department remains in full operations but is still adhering to Covid-19 policies and procedures.

- Current conditions for the month of June were a little more unstable than the previous months and with higher-than-average flows and weather conditions changed the parameters of operations and required operators to monitor production more closely though out the days. On the plus side of operations since cleaning out a lot of the dead vegetation in the North preset pond the Total Organic Carbon removal has increased considerably keeping us safely below state compliance parameters.
- The department took down both the east and west sedimentation basins at the plant and completed a biannual inspection with no noted problems. Basin were also cleaned for the quarterly maintenance program.
- Snowpack conditions are at 1% which concludes the annual run off, during the course of the last few weeks cfs flow has dropped off, which is normal for this time of the year. As of 06/30/21, river flow is at 345cfs. There is no threat at this time of having to implement drought restrictions.
- The Water Conservancy District will continue to hold meetings for the extension of the water distribution system along County Rd 102. The response has picked up some in hopes of the project being able to move forward.
- The department is still working with engineering on working out the final specifics on the La Mesa waterline project and should have bid packages go out the first part of July.
- Have completed 80% of the Utilities Master Plan. Is still a work in progress.
- The Chevron agreement has been fully worked out and is in the signing stage and will go into operation once approval is given and final documentation is received by the department from Chevron. We will meet with the middle of July.
- Completed and posted the annual Consumer Confidence Report for 2020 with one Tier 1 violation which was having to issue a Boil Order for a water line break in May of 2020. No follow up or action is required was required by State.
- Started the annual flushing program for the distribution system and have completed Middle Zone and will start on High Zone next.
- Monthly compliance reports were sent to state with no compliance violations for this reporting period.
- Michael is working on organizing a contractor to work with the Town for the Backflow Cross-connection program and is hoping to schedule sometime in July or August.
- Filed State Eligibility Reports for DOLA grant with State for the year of 2022.
- Jetted various problems spots in Town.
- Had Raw water user meeting on 06/30/2021 and proposed options for the future of the raw water system.
- Worked on Raw water system repairs and maintenance problems with users on their systems.
- Completed partial contract with Timberline for the SCADA system at the Water Plant on upgrades this should allow for some relief on repairs now that we have some spare part for the other unit.

Wastewater Plant:

- Worked on repairs of the aeration systems throughout the facility we have been experiencing problems with the system. Once we repair one air leak another one pops up, this is basically due to the age of the infrastructure.
- Head Works building project. Continued having meetings with SGM and Jocelyn and we have almost finished up
 reviewing all of the specs and details of the project Issued PO on major equipment items needed due to lead times
 on equipment from the manufactures. Working on other pieces of equipment that needs ordering as soon as
 possible also due to lead times.

- Working on the UV system off and on to keep it up and running as long as possible.
- Completed state reports and sent with no violations on compliance for this month.
- Continuing to work on cleaning up of common areas at wastewater plant and patched in potholes in all roadways at the plant.

Utility Department Activities:

- Had 46 Locates, meter reads and rereads, 6 Work orders. High/Low usage report.
- Joe and I assist Public Works in working on the storm water drainage system at various spots around Town.
- In progress the Department started a (Water Audit Project) this will be an ongoing project. This project consists of breaking down and isolating the water users for the town in hopes of identifying potential high-water loss areas by zones. This is a new approach to an old problem. State does not currently have a reporting program for water loss, but it is being recommended down the pike.
- Department still working on a facility assessment and inventory program which also be part of the Utilities Mater Plan.
- Attended meetings with PAC and Douglas Creek Advisory Board and Water Conservancy.

Personnel issues:

None

Notable Issues/events: N/A

Animal Shelter – Submitted by Linda Farney ____

Project status/Current Issues:

- 17 Running At Large
- 3 Impounds
- 1 Dog Relinquished; 1 Cat Relinquished
- 1 Dog Transferred
- 1 Dog Fostered

Personnel Issues/Events: N/A Notable Issues/events: N/A

WRV/Liquor-Code Enforcement – Submitted by Janet Miller

White River Village:

Project status/Current Issues:

- Processed 1 tenant recertifications and sent to USDA
- Regular maintenance and cleaning are always ongoing
- Seasonal deep cleaning of all common areas is continuing this month including:
 - Washing of all walls and pictures in the common areas of facility
 - Washing of all exterior apartment and common area windows
 - o Finished carpet cleaning of remaining common areas
- Began replacement of three concrete ramps along the front of facility along White Avenue which includes:
 - Cutting and tearing out of old concrete
 - Prep work for new concrete installation
- Removed concrete pad in the south parking lot that the garbage dumpster sat on (dumpster was too high for residents to easily use the dumpster)

• Repaired more broken irrigation lines

Personnel Issues/Events:

Notable Issues/events:

• Received grant from Moon Lake Electric for the lighting fixtures and exit signs in all common areas

Λ

Liquor Licensing:

Special Event Permit:

Processed 1 Special Event Permit

Main Street/Town Hall:

- Put new bark down around all Town trees along Main Street
- Watered "Woody" (the tree planted on arbor day) regularly
- Watered and dead headed Town flowers daily
- Fertilized Town flowers weekly
- Finished putting bark down on all the bump outs along Main Street
- Cleaned and weeded PD alleyway
- Watered Main Street trees
- Sprayed weeds at Poole Memorial and Car Museum
- Pruned several trees at Town Hall
- Watered and weeded the bump outs regularly

Notable Issues/events

Code Enforcement – Submitted by Janet Miller_

6 22 020 Domestic Animals Prohibited

Code Enforcement:

•	6.22.020 Domestic Animais Prohibited	U
•	8.08.030 Weeds on Property	25
•	8.08.040 Refuse on Property	15
•	8.08.045 Junk Vehicle on Property	0
•	8.08.047 Vehicle Parking	0
•	8.08.060 Abandoned Containers	1
•	8.08.070 Disposal of Refuse	3
•	8.08.090 Other	1
•	10.06.020 Extended Parking Prohibited	0
•	12.08.030 Obstructing a Highway or Passageway	0
•	262.3 Location Systems	0
•	17.040.040 Mobile Homes and RVs Location	1
•	4.01.010 Public Nuisances	0
•	13.04.110 Meters, Meter Pits, and Service Lines	0
•	Citations Issued in Month of June	1
•	Total New Cases June 2021	28
•	Total Cases Closed	13

Notable Issues/events: None

Planner/Town Engineer - Submitted by: Jocelyn Mullen PE

Project status/Current Issues:

- Headworks Replacement Project Grant
 - Draft dwgs and specifications received from SGM, under review.
- La Mesa Waterline Replacement Project Grant
 - o Draft final drawings and specifications under review
- Main Street Revitalization Grant, Phase 1
 - o Concrete pours completed, Public Works sodding, mounting benches and bike tool tower.
- Main Street Revitalization Grant, Phase 2- Resurfacing Kennedy Dr Multi Use Path
 - Asphalt work went to bid on April 9, 2021, Bids opened April 29, 2021, project awarded to low bidder United Companies on 5/5/2021. Project bid in conjunction with repaving La Mesa Cir. after waterline replacement work complete.
- Police Dispatch upgrades work
 - o Continued coordinating with Jeff Edelson, Elk Mountain
- Wrap up CDOT and BLM permits for completed projects
 - Dave Raley, CDOT, has retired. Mtg scheduled w Paul Anderson, CDOT Craig office, for July 14, 1:00 pm to close out CDOT permits for Pedestrian crossing signs/ Escalante Gazebo project, and Hwy 139 WL project
- Recreation Development work
 - Had telecon w Contour logic trail development/building consultant on 6/21/2021
 - Had telecon w potential new resident of Rangely, John Camponeschi, 7/08/21 regarding his interest in a position w the Town for trail development.
- FEMA Floodplain work
 - Letter dated 6/2021 arrived w requirement for Town to adopt new floodplain designations in ordinance form by 12/2/2021 to remain in compliance w FEMA requirements.
- Cogency project development work
 - Cogency waiting for financing.
- Grants on the Horizon work
 - Looking for a Trail planning grant from CPW or GOCO
- Planning work
 - 6 Notice of Activity's
 - o lot line vacation for S. Low
 - o rezone of 2828 Shale Dr.
 - o P&Z biannual meeting
 - o LaDonna with RBC has retired.

Personnel Issues/Events:

None

Notable Issues/Events:

See above.

- 13 Reports from Officers
- 14 Old Business
- 15 New Business

Public Notice Town of Rangely

Rangely Town Council consideration and approval of the

Lot Line adjustment of lots 5A and 5B of the resubdivision Lot 5 of the redwood estates resubdivision Section 2, T1N, R102W of the 6th pm, Town of Rangely, Rio Blanco County, Colorado

On July 13, 2021 at 7 pm, Rangely Town Council will consider the lot line adjustment for the property as described below.

LEGAL DESCRIPTION LOT 5A

Lot 5A of the Resubdivision of Lot 5 of Redwood Estates Resubdivision according to the plat thereof filed December 4, 2008 as Reception No. 294444 Town of Rangely, Colorado Less & Excepting: Parcel "A" a parcel of land located in Section 2, T1N, A parcel of land located in Section 2, T1N, R102W of the 6th P.M., Town of Rangely, County of Rio Blanco, State of Colorado and Lot 5A of the Resubdivision Lot 5 of the Redwood Estates Resubdivision and being more particularly described as follows: Beginning at a common corner between said Lot 5A and Lot 5B said corner lies S31°26'45"W, 28.83 feet from the N.E. corner of said Lot 5A; thence S31°26'45"W, 20.79 feet; thence S63°06'46"E, 105.90 feet to a point on the easterly line of said Lot 5A; thence along said line, N51°52'09"W, 106.29 feet to the point of beginning. Containing 0.025 acres more or less.

Together With: A Mutual Driveway Access Easement located in said Lot 5A and being more particularly described as follows: Beginning at a common corner between said Lot 5A and Lot 5B said corner lies S31°26'45"W, 28.83 feet from the N.E. corner of said Lot 5A; thence S31°26'45"W, 20.79 feet; thence S51°15'12"E, 128.93 feet to a corner of said Lot 5A; thence along the boundary line of said Lot 5A, S51°15'35"E, 42.89 feet to a corner of said Lot 5A (also on the right-of-way line of West Redwood Lane); thence along said R.O.W. line, 23.39 feet along the arc of a non-tangent curve to the right having a radius of 50.00 feet and a central angle of 26°47'54" to a common corner between said Lot 5A and Lot 5B; thence along the common line between said Lots 5A and 5B, N51°52'09"W, 179.84 feet to the point of beginning.

LEGAL DESCRIPTION LOT 5B

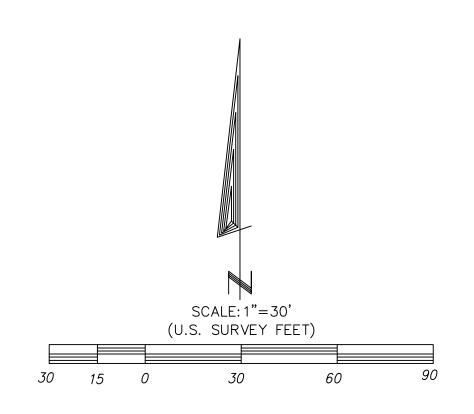
Lot 5B of the Resubdivision of Lot 5 of Redwood Estates Resubdivision according to the plat thereof filed December 4, 2008 as Reception No. 294444 Town of Rangely, Colorado Together With: Parcel "A" a parcel of land located in Section 2, T1N, A parcel of land located in Section 2, T1N, R102W of the 6th P.M., Town of Rangely, County of Rio Blanco, State of Colorado and Lot 5A of the Resubdivision Lot 5 of the Redwood Estates Resubdivision and being more particularly described as follows:Beginning at a common corner between said Lot 5A and Lot 5B said corner lies S31°26'45"W, 28.83 feet from the N.E. corner of said Lot 5A; thence S31°26'45"W, 20.79 feet; thence S63°06'46"E, 105.90 feet to a point on the easterly line of said Lot 5A; thence along said line, N51°52'09"W, 106.29 feet to the point of beginning. Containing 0.025 acres more or less.

Together With: A Mutual Driveway Access Easement located in said Lot 5A and being more particularly described as follows: Beginning at a common corner between said Lot 5A and Lot 5B said corner lies S31°26'45"W, 28.83 feet from the N.E. corner of said Lot 5A; thence S31°26'45"W, 20.79 feet; thence S51°15'12"E, 128.93 feet to a corner of said Lot 5A; thence along the boundary line of said Lot 5A, S51°15'35"E, 42.89 feet to a corner of said Lot 5A (also on the right-of-way line of West Redwood Lane); thence along said R.O.W. line, 23.39 feet along the arc of a non-tangent curve to the right having a radius of 50.00 feet and a central angle of 26°47'54" to a common corner between said Lot 5A and Lot 5B; thence along the common line between said Lots 5A and 5B, N51°52'09"W, 179.84 feet to the point of beginning.

All interested citizens and groups are invited to attend and participate in the consideration of the lot line adjustment..

By:

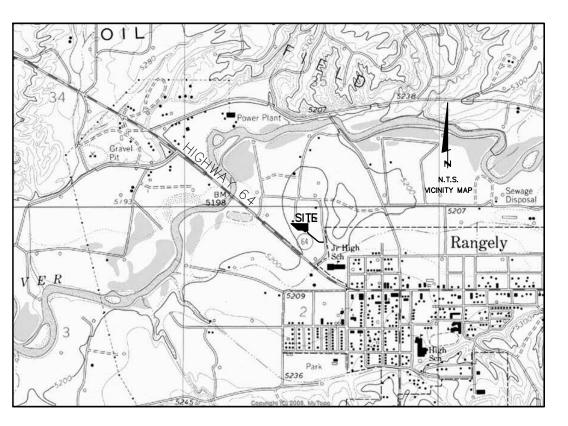
Mary Cox, Clerk/Treasurer



LOT LINE ADJUSTMENT LOTS 5A AND 5B OF THE RESUBDIVISION LOT 5 OF THE REDWOOD ESTATES RESUBDIVISION SECTION 2, T1N, R102W OF THE 6th P.M., TOWN OF RANGELY, RIO BLANCO COUNTY, COLORADO

NOTES AND NOTICES:

- 1) DATE OF SURVEY JUNE, 2021
- 2) SET #4 REBAR & 1" ORANGE PLASTIC CAP (PLS#13901) 18" LONG AND O" OUT OF GROUND
- 3) ◎ FOUND #5 REBAR W/2.5" A.C. (PLS #36574-JSC, INC. OR #12029-JSC, INC.) o" out of ground to 6" under ground.
- 4) BASIS OF BEARING S89°48'25"W BETWEEN THE N.E. CORNER AND THE N.W. CORNER OF LOT 5BB, BETWEEN MONUMENTS AS SHOWN ON PLAT.
- 5) THIS SURVEY DOES NOT CONSTITUTE A TITLE SEARCH FOR OWNERSHIP, RIGHT-OF-WAYS OR EASEMENTS OF RECORD. FOR OWNERSHIP, RIGHT-OF-WAYS AND EASEMENTS OF RECORD, BAKER & ASSOCIATES RELIED UPON THE CLIENT AND THE PLAT OF REDWOOD ESTATES RESUBDIVISION LOT 5 AND COMMONWEALTH TITLE COMPANY. FILE 21-05-37.
- 6) IMPROVEMENTS EXIST ON PARCEL THAT ARE NOT SHOWN. 7) (S89°54'28"E 122.79') DENOTES FIELD MEASURED BEARINGS & DISTANCES IF DIFFERENT FROM
- PLATTED BEARINGS AND DISTANCES. 8) ADDRESS - 514 & 518 WEST REDWOOD LANE., RANGELY, COLORADO, 81648
- 9) MINERAL OWNERSHIP IS NOT A PART OF THIS SUBDIVISION AND THERE IS RECORDED EVIDENCE THAT A MINERAL ESTATE HAS BEEN SEVERED, LEASED OR OTHERWISE CONVEYED FROM THE SURFACE ESTATE AND THAT THERE IS A SUBSTANTIAL LIKELIHOOD THAT A THIRD PARTY HOLDS SOME OR ALL INTEREST IN OIL, GAS, OTHER MINERALS, OR GEOTHERMAL ENERGY IN THE PROPERTY; AND THAT SUCH MINERAL ESTATE MAY INCLUDE THE RIGHT TO ENTER AND USE THE PROPERTY WITHOUT THE SURFACE OWNERS PERMISSION
- 10) PROPERTY IS SUBJECT TO ALL OF THE EXCEPTIONS SHOWN IN THE TITLE COMMITMENT. 11) BASED UPON THE FEMA NATIONAL FLOOD INSURANCE RATE MAP, REVISED SEPTEMBER 28, 1990, THE PROPERTY SHOWN HEREON LIES OUTSIDE OF THE 500 YEAR FLOOD PLAIN
- 12) THE PROPERTY IS SUBJECT TO AN ACCESS EASEMENT DESCRIBED IN RECEPTION NO. 298959
- THIS EASEMENT IS WITHIN THE MUTUAL DRIVEWAY ACCESS EASEMENT SHOWN ON THIS PLAT. 13) THE PURPOSE OF THIS THIS LOT LINE ADJUSTMENT IS TO CHANGE THE LINES BETWEEN LOT 5A & 5B AND TO ADD THE MUTUAL DRIVEWAY ACCESS EASEMENT.
- 14) BOTH LOTS 5A & 5B ARE SUBJECT TO THE MUTUAL DRIVEWAY ACCESS EASEMENT.



SURVEYOR'S CERTIFICATE

I, Lloyd W. Powers being a duly registered Professional Land Surveyor do hereby certify that this plat and survey of the LOT LINE ADJUSTMENT LOTS 5A AND 5B OF THE RESUBDIVISION LOT 5 OF THE REDWOOD ESTATES RESUBDIVISION was made by me and under my direct supervision and that both are accurate to the best of my knowledge. I further certify that monuments and markers were set as required by the Town of Rangely Subdivision Ordinance. Dated this ____ day of _____, A.D. 2021

Colorado Registration Number 13901

OWNED BY:

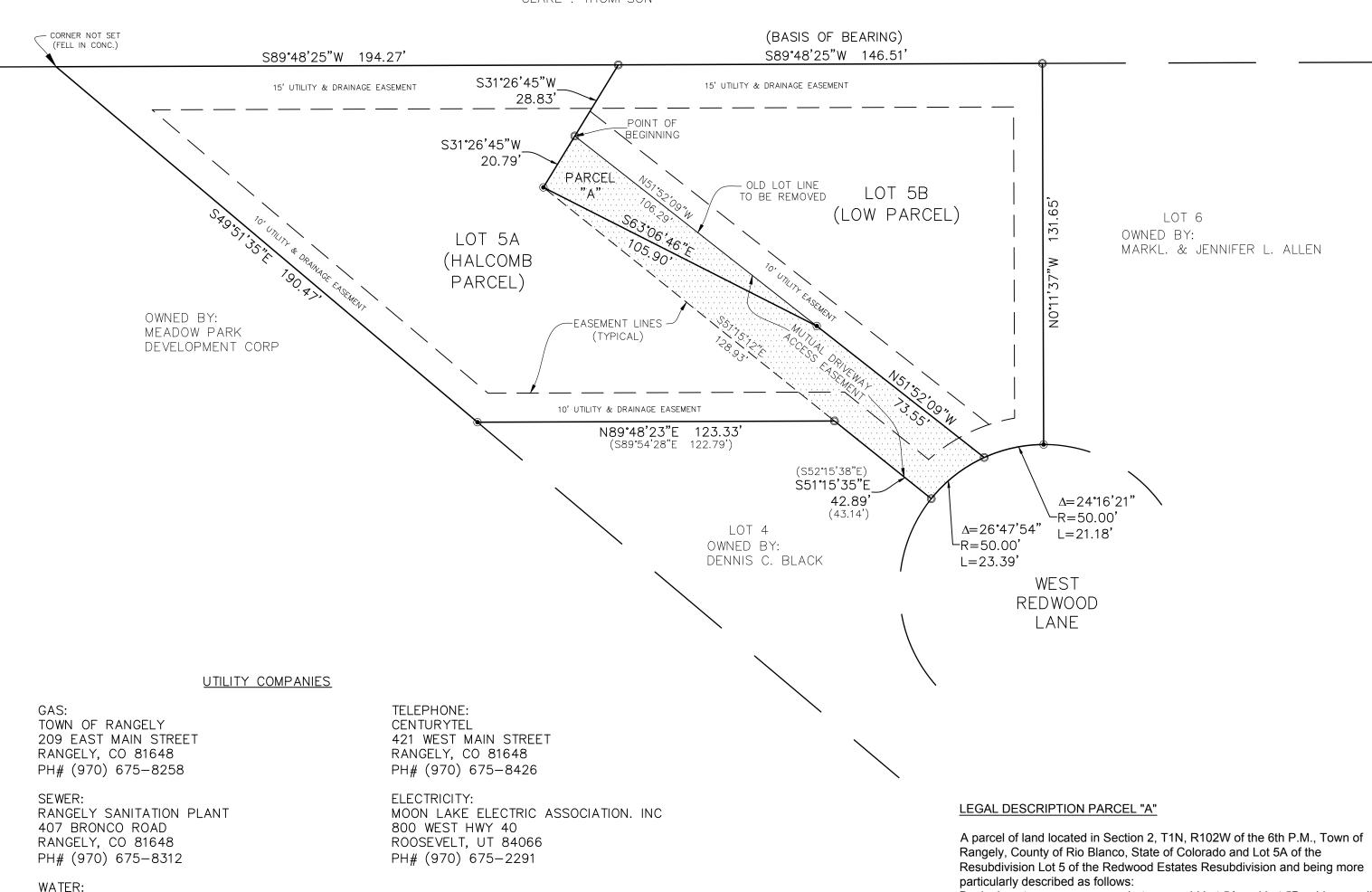
JERRY W. HALCOMB AND LISA D. HALCOMB 1307 14 RD. LOMA CO 81524

TODD J. LOW AND SHALECE LOW 514 REDWOOD LANE RANGELY, CO 81648

PREPARED BY:

POWERS ENTERPRISES, INC. DBA/BAKER & ASSOCIATES 1790 W. VICTORY WAY CRAIG, CO 81625

OWNED BY: CLARE . THOMPSON



ACREAGE ANALYSIS

TYPE OF USE	PRIOR TO LOT LINE ADJUSTMENT	AFTER LOT LINE ADJUSTMENT
LOT 5B	0.32 AC. = 41%	0.345 AC = 44%.
LOT 5A	0.46 AC. = 59%	0.435 AC = 56%.
EASEMENT	0.00 AC.	0.087 AC.

Lot 5A of the Resubdivision of Lot 5 of Redwood Estates Resubdivision according to the plat thereof filed December 4, 2008 as Reception No. 294444 Town of Rangely, Colorado Less & Excepting: Parcel "A" a parcel of land located in Section 2, T1N, R102W of the 6th P.M., Town of Rangely, County of Rio Blanco, State of Colorado and Lot 5A of the Resubdivision Lot 5 of the Redwood Estates Resubdivision and being more particularly described as follows: Beginning at a common corner between said Lot 5A and Lot 5B said corner lies S31°26'45"W, 28.83 feet from the N.E. corner of said Lot 5A; thence S31°26'45"W, 20.79 feet; thence S63°06'46"E, 105.90 feet to a point on the easterly line of said Lot 5A; thence along said line, N51°52'09"W, 106.29 feet to the point of beginning.

LEGAL DESCRIPTION LOT 5A AFTER LOT LINE ADJUSTMENT

LEGAL DESCRIPTION LOT 5B AFTER LOT LINE ADJUSTMENT

Lot 5B of the Resubdivision of Lot 5 of Redwood Estates Resubdivision according to the plat thereof filed December 4, 2008 as Reception No. 294444 Town of Rangely, Colorado

Together With: : Parcel "A" a parcel of land located in Section 2, T1N, R102W of the 6th P.M., Town of Rangely, County of Rio Blanco, State of Colorado and Lot 5A of the Resubdivision Lot 5 of the Redwood Estates Resubdivision and being more particularly described as follows: Beginning at a common corner between said Lot 5A and Lot 5B said corner lies S31°26'45"W, 28.83 feet from the N.E. corner of said Lot 5A; thence S31°26'45"W, 20.79 feet; thence S63°06'46"E, 105.90 feet to a point on the easterly line of said Lot 5A; thence along said line, N51°52'09"W, 106.29 feet to the point of beginning.

OWNER'S CERTIFICATE

I (WE) HEREBY CERTIFY THAT THE PURPOSE OF THIS SUBDIVISION OF LAND IS TO RELOCATE COMMON LOT LNES BETWEEN ADJOINING PROPERTIES. AND TO ADD A MUTUAL DRIVEWAY ACCESS EASEMENT. NO ADDITIONAL PARCELS

JERRY W. HALCOMB	ISA D. HALCOMB
TODD J. LOW	SHALECE LOW
STATE OF COLORADO) SS COUNTY OF RIO BLANCO) The above and foregoing instrument was acthis day of A.D., 20	knowledged before me 21, By Jerry W. Halcomb and Lisa D. Halcomb.
Witness my hand and seal NOTARY PUBLIC	
My commission expires	
STATE OF COLORADO)	
STATE OF COLORADO) SS COUNTY OF RIO BLANCO)	
The above and foregoing instrument was ac	knowledged before me
this day of A.D., 20	21, By Todd J. Low and Shalece Low.
Witness my hand and seal	

Approval by the Town Council

My commission expires ______

The within plat of the LOT LINE ADJUSTMENT LOTS 5A AND 5B OF THE RESUBDIVISION LOT 5 OF THE REDWOOD ESTATES RESUBDIVISION is approved for filing this ______ day of ____ 20____. The dedication of the public ways shown hereon are accepted by the Town of Rangely, State of Colorado, subject to the condition that said Town shall undertake the maintenance of said public ways only after construction of said public ways has been satisfactorily completed to the Town specifications by the sub-divider and a resolution of the Town of Rangely Town Council, Rangely, Colorado, accepting the same, has been adopted and placed on record.

Town Council Town of Rangely, Colorado

Beginning at a common corner between said Lot 5A and Lot 5B said corner lies

S31°26'45"W, 20.79 feet; thence S63°06'46"E, 105.90 feet to a point on the

easterly line of said Lot 5A; thence along said line, N51°52'09"W, 106.29 feet

A Mutual Driveway Access Easement located in said Lot 5A and being more

S31°26'45"W, 28.83 feet from the N.E. corner of said Lot 5A; thence

Beginning at a common corner between said Lot 5A and Lot 5B said corner lies

S31°26'45"W, 20.79 feet; thence S51°15'12"E, 128.93 feet to a corner of said Lot 5A; thence along the boundary line of said Lot 5A, S51°15'35"E, 42.89 feet to a corner of said Lot 5A (also on the right-of-way line of West Redwood Lane); thence along said R.O.W. line, 23.39 feet along the arc of a non-tangent curve to the right having a radius of 50.00 feet and a central angle of 26°47'54" to a common corner between said Lot 5A and Lot 5B; thence along the

common line between said Lots 5A and 5B, N51°52'09"W, 179.84 feet to the

S31°26'45"W, 28.83 feet from the N.E. corner of said Lot 5A; thence

to the point of beginning. Containing 0.025 acres more or less.

LEGAL DESCRIPTION OF EASEMENT

particularly described as follows:

point of beginning.

By: _____ ATTEST: Town Clerk

RIO BLANCO COUNTY CLERK & RECORDER'S CERTIFICATE

NOTICE: According to Colorado law you must commence any legal action based upon any defect in this survey within three years after you first discover such defect. In no event, may any action based upon any defect in this survey be commenced more than ten years from the date of the certification shown hereon

NOTE: The word "certify" or "certification" as used herein is understood to be an expression of professional opinion by the surveyor, based upon his best knowledge, information and belief. As such it does not constitute a guarantee, nor warranty,

BAKER & ASSOCIATES ENGINEERS & LAND SURVEYORS 1790 W. VICTORY WAY CRAIG, COLORADO 81625

RANGELY WATER PLANT

2000 EAST MAIN STREET

RANGELY, CO 81648

PH# (970) 675-2221

Job No. 21062 $\mathsf{HD}\mathsf{-LT}$ Plotted: LWP Disc No.: Date: JUNE 16, 2021 Coord. File: RANGELY/19078 Checked: 1" = 30' Book No.: 189/ Plot File:

LOT LINE ADJUSTMENT LOTS 5A AND 5B OF THE RESUBDIVISION LOT 5 OF THE REDWOOD ESTATES RESUBDIVISION SECTION 2, T1N, R102W OF THE 6th P.M.

TOWN OF RANGELY

Check Register - Summary Council Check Issue Dates: 6/1/2021 - 6/30/2021 Page: 1 Jul 07, 2021 09:20AM

Report Criteria:

Report type: Invoice detail

GL Period	Payee	Invoice GL Account Title	Check Issue Date	Check Number	Invoice Number	Amount
06/21	AFLAC	AFLAC PAYABLE	06/15/2021	82358	076925	289.8
Total	AFLAC:					289.8
06/21	ALL COPY PRODUCTS INC.	OFFICE SUPPLIES/EXPENSE	06/15/2021	82359	29466665	897.6
Total	ALL COPY PRODUCTS INC.:					897.6
06/21	ALL SOUND DESIGN	COMMUNICATIONS	06/15/2021	82360	16369	112.50
Total	ALL SOUND DESIGN:					112.50
06/21	AV - TECH	CAPITAL OUTLAY	06/30/2021	82424	0084764-IN	4,380.7
Total	AV - TECH:					4,380.7
06/21	J. CHRISTOPHER YOUNG, PHD	POLICE MATERIALS/EXPENSE	06/30/2021	82436	062121	900.00
Total	BEHAVIORAL HEALTH & WELLNESS, PLLC:					900.00
06/21	BOHANNAN HUSTON INC	CAPITAL IMPROVEMENTS	06/15/2021	82361	000114832	6,982.50
Total	BOHANNAN HUSTON INC:					6,982.50
06/21	BOY-KO SUPPLY CO	BUILDING/GROUNDS MAINTENANCE	06/30/2021	82425	183233	104.2
Total	BOY-KO SUPPLY CO:					104.2
06/21	CALDWELL, JEANNIE	COMMUNICATIONS	06/30/2021	82426	06/2021 EXP	40.0
Total	CALDWELL, JEANNIE:					40.0
06/21	CANYON PINTADO VETERINARY CLINIC	VETERINARY EXPENSES	06/15/2021	82362	2964	268.09
Total	CANYON PINTADO VETERINARY CLINIC:					268.09
06/21	CASELLE, INC.	PROF/TECH SERVICES	06/15/2021	82363	109733	1,418.00
Total	CASELLE, INC.:					1,418.00
06/21	CEBT	VOLUNTARY/SUP LIFE INS PAYABLE	06/15/2021	82364	INV 0042693	31,830.00
Total	CEBT:					31,830.00
	CENTURYLINK	DWC FISCAL AGENT ACCOUNT COMMUNICATIONS	06/30/2021 06/30/2021		300908689 06/ 300915074 06/	164.18 1,558.86
Total	CENTURYLINK:					1,723.0
06/21	CIMARRON TELECOMMUNICATIONS LLC	COMMUNICATIONS	06/30/2021	82428	71113	55.0
Total	CIMARRON TELECOMMUNICATIONS LLC:					55.0
06/21	COLO DEPT OF HUMAN SVC BITF	COURT FINES PD	06/30/2021	82429	2ND QTR 2021	70.0

06/21 FIRST BANKCARD

06/21 FIRST BANKCARD

06/21 FIRST BANKCARD

BUILDING/GROUNDS MAINTENANCE

OFFICE SUPPLIES/EXPENSE

MARKETING

06/30/2021

06/30/2021

06/30/2021

410.98

771.35

14.99

82432 5917 06/21

82432 7343 06/21

82432 7775 06/21

Page: 2 Check Register - Summary Council Check Issue Dates: 6/1/2021 - 6/30/2021 Page: 3 Jul 07, 2021 09:20AM

Invoice GL Account Title **GL** Period Payee Check Issue Date Check Number Invoice Number Amount 06/21 FIRST BANKCARD OFFICE SUPPLIES/EXPENSE 06/30/2021 82432 9538 06/21 14.99 Total FIRST BANKCARD: 5,478.07 06/21 FPPA FPPA D&D 06/08/2021 14219 PR0606210 476.11 06/21 FPPA FPPA D&D 06/22/2021 14262 PR0620210 436.71 Total FPPA: 912.82 06/21 GALLS LLC UNIFORMS 06/15/2021 82370 018357240 257.37 Total GALLS LLC: 257.37 06/21 GARNER JR., RICHARD E. COMMUNICATIONS 06/15/2021 82371 05/2021 EXP 40.00 Total GARNER JR., RICHARD E.: 40.00 06/21 GEER, LUKE D. MAYOR/COUNCIL 06/15/2021 82372 39 100.00 Total GEER, LUKE D.: 100.00 06/21 GIOVANNI'S ITALIAN GRILL MARKETING 06/15/2021 82373 3602 289.75 Total GIOVANNI'S ITALIAN GRILL: 289.75 06/21 FERGUSON WATERWORKS #1116 WATER MATERIALS/EXPENSE 06/15/2021 82369 56593 422.80 Total GRAND JUNCTION PIPE & SUPPLY: 422.80 06/21 GRANGER, ALISA 06/15/2021 82374 25 100.00 MAYOR/COUNCIL Total GRANGER, ALISA: 100.00 06/21 HACH **CHEMICALS** 06/15/2021 82375 12473176 154.23 06/21 HACH CHEMICALS/LABORATORY 06/15/2021 82375 12479359 278.64 06/21 HACH **CHEMICALS** 06/30/2021 82433 12520946 135.84 Total HACH: 568.71 06/21 HAMBLIN, TIRYNN COMMUNICATIONS 06/15/2021 82376 05/2021 EXP 40.00 Total HAMBLIN, TIRYNN: 40.00 06/21 HILTON, KELLER COMMUNICATIONS 06/15/2021 82377 05/2021 FXP 40.00 Total HILTON, KELLER: 40.00 06/21 HUBER TECHNOLOGY CAPITAL IMPROVEMENTS 06/30/2021 82434 LL10004952 28,504.00 Total HUBER TECHNOLOGY: 28,504.00 06/21 IDENTITY GRAPHICS LLC CAPITAL OUTLAY 06/30/2021 82435 13918 1 596 00 Total IDENTITY GRAPHICS LLC: 1.596.00 06/21 JACK'S BUMPERS **CAPITAL OUTLAY** 06/15/2021 82378 006205 1,600.00

GL Period	Payee	Invoice GL Account Title	Check Issue Date	Check Number Invoice N	umber Amount
Total	JACK'S BUMPERS:				1,600.00
06/21	JOHN ELWAY CHEVROLET	CAPITAL OUTLAY	06/30/2021	82437 DEAL #28	39,175.00
Total	JOHN ELWAY CHEVROLET:				39,175.00
06/21	JORDAN, KENYON P	POLICE MATERIALS/EXPENSE	06/15/2021	82379 2305-6	265.00
Total	JORDAN, KENYON P:				265.00
06/21	JULIUS EQUIPMENT	CUSTOMERS - RESIDENTIAL	06/30/2021	82438 BLKWTR	RFN 28.52
Total	JULIUS EQUIPMENT:				28.52
06/21	LASER TECHNOLOGY, INC.	POLICE MATERIALS/EXPENSE	06/15/2021	82380 180952	138.00
Total	LASER TECHNOLOGY, INC.:				138.00
06/21	LEBLEU, JEFF	DEPARTMENTAL MATERIALS/EXPENS	06/15/2021	82381 06/2021 E	EXP 185.00
Total	LEBLEU, JEFF:				185.00
06/21	LEXIPOL LLC	POLICE MATERIALS/EXPENSE	06/15/2021	82382 INVLEX2	2,395.00
Total	LEXIPOL LLC:				2,395.00
06/21	MAIL SERVICES	OFFICE SUPPLIES/EXPENSE	06/15/2021	82383 1792052	659.2
Total	MAIL SERVICES:				659.2
	MCDONALD, CHERYL MCDONALD, CHERYL	DWC FISCAL AGENT ACCOUNT DWC FISCAL AGENT ACCOUNT	06/15/2021 06/30/2021	14224 05/21 EX 14263 06/2021 E	
Total	MCDONALD, CHERYL:				382.42
06/21	MESA COUNTY LANDFILL	CAPITAL OUTLAY	06/30/2021	82439 937009	615.84
Total	MESA COUNTY LANDFILL:				615.84
06/21	MIDWEST RADAR & EQUIPMENT	VHCL/EQUIP OPER/MAINT	06/15/2021	82384 170069	200.00
Total	MIDWEST RADAR & EQUIPMENT:				200.00
	MOON LAKE ELECTRIC ASSN. MOON LAKE ELECTRIC ASSN.	UTILITIES UTILITIES	06/15/2021 06/15/2021	82385 4 82385 87	1,250.18 13,911.98
Total	MOON LAKE ELECTRIC ASSN.:				15,162.10
06/21	MOTOROLA SOLUTIONS, INC.	CAPITAL IMPROVEMENTS	06/30/2021	82440 11870512	41 77,958.00
Total	MOTOROLA SOLUTIONS, INC.:				77,958.00
06/21	MOUNTAIN STATES PIPE & SUPPLY	CAPITAL OUTLAY	06/30/2021	82441 INV19169	3,304.00
Total	MOUNTAIN STATES PIPE & SUPPLY:				3,304.00
06/21	MULLEN, JOCELYN	COMPUTER PROCESSING	06/15/2021	82386 05/2021 E	EXP 40.00

RANGELY AUTO PARTS & SUPPLY

RANGELY AUTO PARTS & SUPPLY

06/21

BUILDING/GROUNDS MAINTENANCE

MACHINERY OPERATIONS & MAINT

06/15/2021

06/15/2021

82393

582806

82393 582819

19.99

7.28

Page: 5

6

GI Period Pavee Invoice GL Account Title Check Issue Date Check Number Invoice Number Amount 06/21 RANGELY AUTO PARTS & SUPPLY MACHINERY OPERATIONS/MAINT 06/30/2021 82449 583423 16.98 06/21 **RANGELY AUTO PARTS & SUPPLY BUILDING/GROUNDS MAINTENANCE** 06/30/2021 82449 583484 8.29 **RANGELY AUTO PARTS & SUPPLY BUILDING/GROUNDS MAINTENANCE** 06/30/2021 82449 583936 24.28 **RANGELY AUTO PARTS & SUPPLY** VEHICLE/EQUIPMENT OPS/MAINT 06/30/2021 82449 584110 11 98 Total RANGELY AUTO PARTS & SUPPLY: 553.04 06/21 RANGELY DISTRICT HOSPITAL PROF/TECH SERVICES 06/15/2021 82394 821K15452 50.00 Total RANGELY DISTRICT HOSPITAL 50.00 06/21 RANGELY HARDWARE OFFICE SUPPLIES/EXPENSE 06/15/2021 82395 405176 13.98 06/21 RANGELY HARDWARE BUILDING/GROUNDS MAINTENANCE 06/15/2021 82395 405303 33.26 RANGELY HARDWARE **BUILDING/GROUNDS MAINTENANCE** 06/15/2021 82395 405371 18.99 RANGELY HARDWARE **BUILDING/GROUNDS MAINTENANCE** 06/15/2021 82395 405378 19.56 RANGELY HARDWARE BUILDING/GROUNDS MAINTENANCE 06/15/2021 82395 405384 98.97 06/21 RANGELY HARDWARE **BUILDING/GROUNDS MAINTENANCE** 06/15/2021 82395 405415 54.79 06/21 RANGELY HARDWARE DEPARTMENTAL MATERIALS/EXPENS 06/15/2021 82395 405416 32.94 82395 06/21 RANGELY HARDWARE DEPARTMENTAL MATERIALS/EXPENS 06/15/2021 405418 32.94-RANGELY HARDWARE 82395 405456 06/21 VETERINARY EXPENSES 06/15/2021 2 59 GAS MATERIALS/EXPENSE RANGELY HARDWARE 82395 405802 06/21 06/15/2021 17 18 06/21 RANGELY HARDWARE CAPITAL OUTLAY 06/15/2021 82395 405965 312.50 06/21 RANGELY HARDWARE **BUILDING MAINTENANCE** 06/15/2021 82395 405973 35.99 06/21 RANGELY HARDWARE OFFICE SUPPLIES/EXPENSE 06/15/2021 82395 406234 37.98 RANGELY HARDWARE **MACHINERY OPERATIONS & MAINT** 82395 406426 06/21 06/15/2021 22.99 06/21 RANGELY HARDWARE BUILDING/GROUNDS MAINTENANCE 06/15/2021 82395 406432 42.99 RANGELY HARDWARE 06/21 BUILDING/GROUNDS MAINTENANCE 06/15/2021 82395 406593 2.59 06/21 RANGELY HARDWARE DEPARTMENTAL MATERIALS/EXPENS 06/15/2021 82395 406604 12.99 06/21 RANGELY HARDWARE **BUILDING/GROUNDS MAINTENANCE** 06/15/2021 82395 406678 35.97 RANGELY HARDWARE **BUILDING/GROUNDS MAINTENANCE** 06/21 06/15/2021 82395 406683 13 99 RANGELY HARDWARE 06/21 BUILDING MAINTENANCE 06/15/2021 82395 406934 25.48 06/21 RANGELY HARDWARE MARKETING 06/15/2021 82395 406937 15.47 BUILDING/GROUNDS MAINTENANCE 06/21 RANGELY HARDWARE 06/15/2021 82395 407156 4.49 06/21 RANGELY HARDWARE HOUSING MANAGEMENT EXPENSE 06/15/2021 82395 407184 68.52 OFFICE SUPPLIES/EXPENSE 06/21 RANGELY HARDWARE 06/15/2021 82395 407330 37.76 RANGELY HARDWARE **BUILDING/GROUNDS MAINTENANCE** 82395 407389 23.48 06/21 06/15/2021 RANGELY HARDWARE DEPARTMENTAL MATERIALS/EXPENS 06/15/2021 82395 407445 3.98 06/21 RANGELY HARDWARE DWC FISCAL AGENT ACCOUNT 06/15/2021 82395 407453 15 98 06/21 RANGELY HARDWARE **BUILDING/GROUNDS MAINTENANCE** 06/15/2021 82395 407473 13.99 06/21 RANGELY HARDWARE STREETS/DRAINAGE MATLS/EXPENS 06/15/2021 82395 407479 9.57 06/21 RANGELY HARDWARE STREETS/DRAINAGE MATLS/EXPENS 06/15/2021 82395 407481 6 60-06/21 RANGELY HARDWARE STREETS/DRAINAGE MATLS/EXPENS 06/15/2021 82395 407483 54 06/21 RANGELY HARDWARE STREETS/DRAINAGE MATLS/EXPENS 06/15/2021 82395 407485 2 97-RANGELY HARDWARE 06/21 BUILDING MAINTENANCE 06/15/2021 82395 407859 12 99 06/21 RANGELY HARDWARE BUILDING MAINTENANCE 06/15/2021 82395 407908 8.49 06/21 RANGELY HARDWARE UNIFORMS 06/15/2021 82395 407929 20.99 RANGELY HARDWARE **BUILDING/GROUNDS MAINTENANCE** 407935 06/21 06/15/2021 82395 13.49 06/21 RANGELY HARDWARE MACHINERY OPERATIONS/MAINT 06/15/2021 82395 407937 379.00 06/21 RANGELY HARDWARE BUILDING MAINTENANCE 06/15/2021 82395 407943 11.99 06/21 RANGELY HARDWARE SEWER MATERIALS/EXPENSE 06/15/2021 82395 408034 53.98 06/21 RANGELY HARDWARE **BUILDING/GROUNDS MAINTENANCE** 06/15/2021 82395 408085 102 87 RANGELY HARDWARE **BUILDING/GROUNDS MAINTENANCE** 408125 06/21 06/15/2021 82395 28 97 RANGELY HARDWARE BUILDING/GROUNDS MAINTENANCE 408134 06/21 06/15/2021 82395 15.50 06/21 RANGELY HARDWARE OFFICE SUPPLIES/EXPENSE 06/15/2021 82395 408136 16.96 06/21 RANGELY HARDWARE BUILDING/GROUNDS MAINTENANCE 06/15/2021 82395 408142 24.47 06/21 RANGELY HARDWARE **BUILDING/GROUNDS MAINTENANCE** 06/15/2021 82395 408157 44.97 RANGELY HARDWARE MACHINERY OPERATIONS/MAINT 06/15/2021 82395 408172 302.97 06/21 RANGELY HARDWARE **BUILDING/GROUNDS MAINTENANCE** 82395 408175 06/15/2021 10.98

Check Register - Summary Council Check Issue Dates: 6/1/2021 - 6/30/2021 Page: 7 Jul 07, 2021 09:20AM

GL Period	Payee	Invoice GL Account Title	Check Issue Date	Check Number	Invoice Number	Amount
06/21	RANGELY HARDWARE	OFFICE SUPPLIES/EXPENSE	06/15/2021	82395	408246	17.56
06/21	RANGELY HARDWARE	MACHINERY OPERATIONS/MAINT	06/15/2021	82395	408258	53.40
06/21	RANGELY HARDWARE	MACHINERY OPERATIONS/MAINT	06/15/2021	82395	408287	1.22
06/21	RANGELY HARDWARE	DEPARTMENTAL MATERIALS/EXPENS	06/15/2021	82395	408290	23.78
06/21	RANGELY HARDWARE	VHCL/EQUIP OPER/MAINT	06/15/2021	82395	408306	9.58
06/21	RANGELY HARDWARE	MACHINERY OPERATIONS/MAINT	06/15/2021	82395	408327	5.79
06/21	RANGELY HARDWARE	BUILDING MAINTENANCE	06/15/2021	82395	408341	157.99
06/21	RANGELY HARDWARE	BUILDING MAINTENANCE	06/15/2021	82395	408506	72.99
06/21	RANGELY HARDWARE	BUILDING/GROUNDS MAINTENANCE	06/15/2021	82395	408530	64.95
06/21	RANGELY HARDWARE	BUILDING/GROUNDS MAINTENANCE	06/15/2021	82395	408533	9.99
06/21	RANGELY HARDWARE	BUILDING/GROUNDS MAINTENANCE	06/15/2021	82395	408544	41.99
06/21	RANGELY HARDWARE	BUILDING MAINTENANCE	06/15/2021	82395	408580	29.99
06/21	RANGELY HARDWARE	MACHINERY OPERATIONS/MAINT	06/15/2021	82395	408632	36.95
06/21	RANGELY HARDWARE	OFFICE SUPPLIES/EXPENSE	06/15/2021	82395	408641	23.80
06/21	RANGELY HARDWARE	CAPITAL OUTLAY	06/15/2021	82395	408646	305.64
06/21	RANGELY HARDWARE	MACHINERY OPERATIONS/MAINT	06/15/2021	82395	408658	8.38
06/21	RANGELY HARDWARE	BUILDING MAINTENANCE	06/15/2021	82395	408672	22.26
06/21	RANGELY HARDWARE	CAPITAL OUTLAY	06/15/2021	82395	408688	35.56
06/21	RANGELY HARDWARE	CAPITAL OUTLAY	06/15/2021	82395	408689	7.96
06/21	RANGELY HARDWARE	MACHINERY OPERATIONS/MAINT	06/15/2021	82395	408691	43.73
06/21	RANGELY HARDWARE	CAPITAL OUTLAY	06/15/2021		408697	19.53
06/21	RANGELY HARDWARE	BUILDING MAINTENANCE	06/15/2021		408753	19.58
06/21	RANGELY HARDWARE	BUILDING MAINTENANCE	06/15/2021	82395	408758	29.99
06/21	RANGELY HARDWARE	BUILDING/GROUNDS MAINTENANCE	06/15/2021		408767	32.77
06/21	RANGELY HARDWARE	BUILDING/GROUNDS MAINTENANCE	06/15/2021		408768	51.96
06/21	RANGELY HARDWARE	DEPARTMENTAL MATERIALS/EXPENS	06/15/2021		408801	29.18
06/21	RANGELY HARDWARE	SEWER MATERIALS/EXPENSE	06/15/2021	82395	408840	52.99
06/21	RANGELY HARDWARE	BUILDING/GROUNDS MAINTENANCE	06/15/2021	82395	408858	41.97
06/21	RANGELY HARDWARE	MACHINERY OPERATIONS & MAINT	06/15/2021		409246	245.32
06/21	RANGELY HARDWARE	CAPITAL OUTLAY	06/30/2021		408784	15.27
06/21	RANGELY HARDWARE	BUILDING/GROUNDS MAINTENANCE	06/30/2021		408854	.31
06/21	RANGELY HARDWARE	BUILDING/GROUNDS MAINTENANCE	06/30/2021		408856	10.77
06/21	RANGELY HARDWARE	BUILDING MAINTENANCE	06/30/2021	82450	408888	4.79
06/21	RANGELY HARDWARE	DWC FISCAL AGENT ACCOUNT	06/30/2021	82450		7.77
06/21	RANGELY HARDWARE	BUILDING/GROUNDS MAINTENANCE	06/30/2021		409204	15.99
06/21	RANGELY HARDWARE	DEPARTMENTAL MATERIALS/EXPENS	06/30/2021		409271	459.84
06/21	RANGELY HARDWARE	BUILDING MAINTENANCE	06/30/2021		409272	2.99
06/21	RANGELY HARDWARE	BUILDING/GROUNDS MAINTENANCE	06/30/2021		409323	20.86
06/21	RANGELY HARDWARE	BUILDING MAINTENANCE	06/30/2021		409331	11.99
	RANGELY HARDWARE	BUILDING MAINTENANCE	06/30/2021		409366	44.98
	RANGELY HARDWARE	BUILDING/GROUNDS MAINTENANCE	06/30/2021		409416	208.20
	RANGELY HARDWARE	SEWER MATERIALS/EXPENSE	06/30/2021		409420	153.35
	RANGELY HARDWARE	GAS MATERIALS/EXPENSE	06/30/2021		409425	49.25
	RANGELY HARDWARE	BUILDING MAINTENANCE	06/30/2021		409435	4.99
	RANGELY HARDWARE	BUILDING/GROUNDS MAINTENANCE	06/30/2021	82450	409483	77.94
	RANGELY HARDWARE	BUILDING/GROUNDS MAINTENANCE	06/30/2021		409485	8.28-
	RANGELY HARDWARE	VETERINARY EXPENSES	06/30/2021		409494	18.17
	RANGELY HARDWARE	BUILDING/GROUNDS MAINTENANCE	06/30/2021		409536	19.99
	RANGELY HARDWARE	BUILDING MAINTENANCE	06/30/2021		409549	59.98
	RANGELY HARDWARE	BUILDING MAINTENANCE	06/30/2021		409779	59.93
	RANGELY HARDWARE	BUILDING/GROUNDS MAINTENANCE	06/30/2021		409799	121.82
	RANGELY HARDWARE	BUILDING/GROUNDS MAINTENANCE	06/30/2021		409800	29.99
	RANGELY HARDWARE	BUILDING/GROUNDS MAINTENANCE	06/30/2021		409807	31.04
	RANGELY HARDWARE	DEPARTMENT MATERIALS/EXPENSE	06/30/2021		409818	36.28
	RANGELY HARDWARE	BUILDING/GROUNDS MAINTENANCE	06/30/2021		409831	15.99
	RANGELY HARDWARE	OFFICE SUPPLIES/EXPENSE	06/30/2021		409854	15.44
	RANGELY HARDWARE	BUILDING/GROUNDS MAINTENANCE	06/30/2021		409880	7.58
	RANGELY HARDWARE	OFFICE SUPPLIES/EXPENSE	06/30/2021		409893	39.99
00/21	TO STOCK I IN STOCK IN STATE OF THE STATE OF	OT THE GOLD LILES/LAF LINGL	00/00/2021	02400	.00000	55.55

GL Period	Payee	Invoice GL Account Title	Check Issue Date	Check Number	Invoice Number	Amount
06/21	RANGELY HARDWARE	BUILDING MAINTENANCE	06/30/2021	82450	409900	40.26
06/21	RANGELY HARDWARE	DEPARTMENT MATERIALS/EXPENSE	06/30/2021	82450	409918	32.98
06/21	RANGELY HARDWARE	DEPARTMENTAL MATERIALS/EXPENS	06/30/2021	82450	409932	47.98
06/21	RANGELY HARDWARE	BUILDING/GROUNDS MAINTENANCE	06/30/2021	82450	409934	71.87
06/21	RANGELY HARDWARE	BUILDING MAINTENANCE	06/30/2021	82450	410003	121.51
06/21	RANGELY HARDWARE	BUILDING/GROUNDS MAINTENANCE	06/30/2021	82450	410007	71.88
06/21	RANGELY HARDWARE	BUILDING/GROUNDS MAINTENANCE	06/30/2021	82450	410036	2.58
06/21	RANGELY HARDWARE	CAPITAL OUTLAY	06/30/2021	82450	410110	721.03
06/21	RANGELY HARDWARE	BUILDING MAINTENANCE	06/30/2021	82450	410114	24.99
06/21	RANGELY HARDWARE	DEPARTMENT MATERIALS/EXPENSE	06/30/2021	82450	410116	7.71
06/21	RANGELY HARDWARE	DEPARTMENT MATERIALS/EXPENSE	06/30/2021	82450	410117	13.49
06/21	RANGELY HARDWARE	BUILDING/GROUNDS MAINTENANCE	06/30/2021	82450	410120	77.94
06/21	RANGELY HARDWARE	BUILDING/GROUNDS MAINTENANCE	06/30/2021	82450	410145	18.99
06/21	RANGELY HARDWARE	DEPARTMENTAL MATERIALS/EXPENS	06/30/2021	82450	410352	6.49
06/21	RANGELY HARDWARE	BUILDING/GROUNDS MAINTENANCE	06/30/2021	82450	410414	15.99
06/21	RANGELY HARDWARE	MACHINERY OPERATIONS & MAINT	06/30/2021	82450	410419	62.98
06/21	RANGELY HARDWARE	BUILDING MAINTENANCE	06/30/2021	82450	410471	.99
06/21	RANGELY HARDWARE	BUILDING/GROUNDS MAINTENANCE	06/30/2021	82450	410498	5.29
06/21	RANGELY HARDWARE	OFFICE SUPPLIES/EXPENSE	06/30/2021	82450	410522	29.98
06/21	RANGELY HARDWARE	OFFICE SUPPLIES/EXPENSE	06/30/2021	82450	410564	8.49
Total	RANGELY HARDWARE:					6,453.05
06/21	RANGELY SCHOOL FOUNDATION, INC	FOUNDATION TRANSFER	06/15/2021	82396	MAY 2021	14,305.73
Total	RANGELY SCHOOL FOUNDATION, INC:					14,305.73
06/21	RANGELY TRASH SERVICE	BUILDING MAINTENANCE	06/15/2021	82397	105741	825.00
Total	RANGELY TRASH SERVICE:					825.00
00/04	DANGELY TOWN OF	LITUITIEO	00/45/0004	00000	TOD 05/0004	0.005.40
06/21	RANGELY, TOWN OF	UTILITIES	06/15/2021	82398	TOR 05/2021	2,685.43
06/21	RANGELY, TOWN OF	UTILITIES	06/15/2021	82398	WRV 05/2021	1,659.19
Total	RANGELY, TOWN OF:					4,344.62
06/21	RAY ALLEN MANUFACTURING	POLICE MATERIALS/EXPENSE	06/30/2021	82451	RINV192670	343.94
Total	RAY ALLEN MANUFACTURING:					343.94
06/21	RESPOND FIRST AID SYSTEMS	OFFICE SUPPLIES/EXPENSE	06/30/2021	82452	000846	39.75
Total	RESPOND FIRST AID SYSTEMS:					39.75
06/21	RIO BLANCO COUNTY	BUILDING INSPECTOR	06/15/2021	82399	05/21 BLDG S	516.19
06/21	RIO BLANCO COUNTY	COMMUNICATIONS	06/15/2021	82399	0521-11	405.00
06/21	RIO BLANCO COUNTY SALES & USE TAX	GENERAL SALES TAX - STATE	06/15/2021	82400	SALES TAX 05	174,614.59
Total	RIO BLANCO COUNTY:					175,535.78
06/21	RIO BLANCO HERALD TIMES	MARKETING	06/15/2021	82401	22286	206.38
Total	RIO BLANCO HERALD TIMES:					206.38
06/21	ROBIE, TREY	MAYOR/COUNCIL	06/15/2021	14221	63	100.00
Total	ROBIE, TREY:					100.00

GL Period	Payee	Invoice GL Account Title	Check Issue Date	Check Number	Invoice Number	Amount
06/21	SBT INTERNET	DWC FISCAL AGENT ACCOUNT	06/15/2021	82402	024563	45.0
Total	SBT INTERNET:					45.0
06/21	SCL HEALTH	PROF/TECH SERVICES	06/15/2021	82403	3385502	226.0
Total	SCL HEALTH:					226.0
	SENERGY BUILDERS, LLC.	HOUSING MANAGEMENT EXPENSE	06/15/2021		SAGE RENT 0	3,914.0
06/21	SENERGY BUILDERS, LLC.	HOUSING MANAGEMENT EXPENSE	06/15/2021	82404	TRUE VALUE	68.5
Total	SENERGY BUILDERS, LLC.:					3,845.4
	SGS ACCUTEST INC.	CHEMICALS/LABORATORY	06/15/2021		52160126059	424.1
06/21	SGS ACCUTEST INC.	CHEMICALS	06/15/2021		52160127273	252.4
	SGS ACCUTEST INC.	CHEMICALS	06/15/2021		52160127274	173.9
	SGS ACCUTEST INC.	CHEMICALS	06/15/2021		52160127332	99.5
06/21	SGS ACCUTEST INC.	CHEMICALS/LABORATORY	06/15/2021	82405	52160127369	99.5
Total	SGS ACCUTEST INC.:					1,049.5
06/21	SHAFFER, ANDREW	MAYOR/COUNCIL	06/15/2021	14222	87	150.0
	SHAFFER, ANDREW	MARKETING	06/15/2021		COGENCY 05/	70.6
Total	SHAFFER, ANDREW:					220.6
06/21	SHEEPDOG GUARDIAN CONSULTING	TRAINING/PROF DEVELOPMENT	06/30/2021	82453	1291	225.0
Total	SHEEPDOG GUARDIAN CONSULTING:					225.0
06/21	SIMS, TERESA	JUDGES	06/15/2021	82407	STMNT 06/202	150.0
Total	SIMS, TERESA:					150.0
06/21	STANDARD INSURANCE COMPANY RC	VOLUNTARY/SUP LIFE INS PAYABLE	06/30/2021	82454	160730 06/202	718.1
Total	STANDARD INSURANCE COMPANY RC:					718.
06/21	STEARNS CONSTRUCTION, INC.	CAPITAL OUTLAY	06/30/2021	82455	035830	30,187.2
Total	STEARNS CONSTRUCTION, INC.:					30,187.2
06/21	SUMMIT ENERGY, LLC	NATURAL GAS PURCHASES	06/15/2021	82408	05211RANG	12,985.8
Total	SUMMIT ENERGY, LLC:					12,985.8
06/21	THATCHER CHEMICAL CO.	CHEMICALS/LABORATORY	06/15/2021	82409	1520648	4,394.2
Total	THATCHER CHEMICAL CO.:					4,394.2
06/21	TIMBER LINE ELECTRIC & CONTROL	CAPITAL OUTLAY	06/15/2021	82410	21084	21,466.0
Total	TIMBER LINE ELECTRIC & CONTROL:					21,466.0
	TRANSUNION RISK & ALTERNATIVE	PROF/TECH SERVICES	06/15/2021	82411	STMNT 06/202	75.0
06/21	TO A COMON MOR A METERIA MITTE	THOTTEOTICENTICE	00/10/2021	02411	011VII 1 00/202	

GL Period	Payee	Invoice GL Account Title	Check Issue Date	Check Number	Invoice Number	Amount
06/21	TROPHY CASE, THE	DWC FISCAL AGENT ACCOUNT	06/30/2021	82456	78377	27.65
Total	TROPHY CASE, THE:					27.65
	TURTLE TRACKS TURTLE TRACKS	UNIFORMS TRAINING/PROF DEVELOPMENT	06/30/2021 06/30/2021	82457 82457		65.00 415.00
Total	TURTLE TRACKS:					480.00
06/21	U.S. TRACTOR & HARVEST, INC	MACHINERY OPERATIONS/MAINT	06/15/2021	82412	P60426	329.68
Total	U.S. TRACTOR & HARVEST, INC:					329.68
06/21	UNCC	PROFESSIONAL/TECHNICAL SERVIC	06/15/2021	82413	221051232	73.92
Total	UNCC:					73.92
	USA BLUEBOOK USA BLUEBOOK	CHEMICALS/LABORATORY DEPARTMENT MATERIALS/EXPENSE	06/15/2021 06/30/2021		607894 644835	531.63 159.07
Total	USA BLUEBOOK:					690.70
06/21	VERIZON WIRELESS	BUILDING MAINTENANCE	06/15/2021	82415	9880597774	720.19
Total	VERIZON WIRELESS:					720.19
06/21	WEBBER, TIMOTHY J.	MAYOR/COUNCIL	06/15/2021	14223	8	100.00
Total	WEBBER, TIMOTHY J.:					100.00
06/21	WEST, ANTHONY J	POLICE MATERIALS/EXPENSE	06/15/2021	82416	62021	1,000.00
Total	WEST, ANTHONY J:					1,000.00
06/21	WEX BANK	FUEL	06/15/2021	82417	72125991	3,885.03
Total	WEX BANK:					3,885.03
06/21	WHITE CAP LP	BUILDING MAINTENANCE	06/30/2021	82459	10014444334	162.38
Total	WHITE CAP LP:					162.38
06/21	WHITE RIVER MARKET WHITE RIVER MARKET WHITE RIVER MARKET	OFFICE SUPPLIES/EXPENSE GAS MATERIALS/EXPENSE DEPARTMENTAL MATERIALS/EXPENS	06/30/2021 06/30/2021 06/30/2021	82460	210622-2-1-1-2 210624-2-1-1-6 210629-2-1-1-1	19.95 26.45 37.99
Total	WHITE RIVER MARKET:					84.39
06/21	WILCZEK, KAREN S	JUDGES	06/15/2021	82418	STMNT 06/202	300.00
Total	WILCZEK, KAREN S:					300.00
06/21 06/21	WRB REC & PARK DISTRICT	DUES/CONTRIBUTIONS MARKETING MARKETING MARKETING	06/15/2021 06/30/2021 06/30/2021 06/30/2021	82419 82461 82461 82461	1252 1253	45.50 2,500.00 2,500.00 120.00

GL Period	Payee	Invoice GL Account Title	Check Issue Date	Check Number	Invoice Number	Amount
Total WRB REC	& PARK DISTRICT:					5,165.50
Grand Totals:						563,664.75

Summary by General Ledger Account Number

GL Account		Debit	Credit	Proof
01	-11700	.00	17.00-	17.00-
01	-21500	17.00	.00	17.00
10	-14100	3,470.00	.00	3,470.00
10	-21500	268.94	422,949.17-	422,680.23-
10	-22255	16,379.30	.00	16,379.30
10	-22270	1,302.46	.00	1,302.46
	-22280	1,964.49	.00	1,964.49
10	-22290	31,436.00	.00	31,436.00
10	-22292	1,130.97	218.15-	912.82
10	-22295	289.87	.00	289.87
	-22298	1,112.13	.00	1,112.13
	31-300	174,614.59	.00	174,614.59
	-36-400	10.00	.00	10.00
	36-410	60.00	.00	60.00
	-36-615	643.00	.00	643.00
	41-110	650.00	.00	650.00
	41-200	118.17	.00	118.17
	41-210	53.87	.00	53.87
	41-220	30.55	.00	30.55
	41-250	112.50		112.50
	41-400	45.50	.00 .00	45.50
	42-110	450.00	.00	450.00
	42-110	1,130.50	.00	1,130.50
	43-200	262.49		262.49
	43-200	981.00	.00 .00	981.00
	43-220	837.65 772.04	.00	837.65
	43-250	772.04	.00	772.04
	43-270	1,270.10	.00	1,270.10
	44-200	962.08	.00	962.08
	44-205	181.00	.00	181.00
	44-220	1,418.00	.00	1,418.00
	46-200	23.41	.00	23.41
	46-205	101.00	.00	101.00
	46-220	170.00	.00	170.00
	46-250	179.54	.00	179.54
	46-260	2,446.48	8.28-	2,438.20
	46-270	444.12	.00	444.12
	46-280	978.95	.00	978.95
	46-285	423.70	.00	423.70
	46-800	2,400.00	.00	2,400.00
	48-115	516.19	.00	516.19
	48-200	42.64	.00	42.64
	-48-205 -48-250	40.00	.00	40.00 40.00
	48-300	40.00 6,554.92	.00 .00	6,554.92
	49-640	14,305.73	.00	14,305.73
	-54-200	918.53	.00	918.53

51-30-100 45.52 .00 45.52 51-71-200 71.17 .00 71.17 51-71-205 101.00 .00 101.00 51-71-220 600.00 .00 600.00 51-71-250 613.84 .00 613.84 51-71-260 92.00 .00 92.00 51-71-270 4,861.11 .00 4,861.11 51-71-285 455.60 .00 455.60 51-71-330 399.58 .00 399.58 51-71-350 5,728.12 .00 5,728.12 51-71-700 23,118.00 .00 23,118.00 51-72-200 10.75 .00 10.75 51-72-250 101.00 .00 101.00 51-72-330 422.80 .00 422.80 51-73-800 6,982.50 .00 6,982.50 51-73-270 1,019.41 .00 1,019.41 52-21500 .00 16,219.90- 52-40-200 23.41 .00 23.41 52-40-205 101.00 .00 101.00	GL Account	Debit	Credit	Proof
10-54-210 411.38	10-54-205	181.00	.00	181.00
10-54-220	10-54-210			411.38
10-54-250 674.51	10-54-220	471.00	.00	471.00
10-54-260	10-54-230	3,390.64	.00	3,390.64
10-54-270	10-54-250	674.51	.00	674.51
10-54-280	10-54-260	64.50	.00	64.50
10-54-285	10-54-270	423.37	.00	423.37
10-54-320 867.35 .00 867.35 10-54-330 5,041.94 .00 5,041.94 10-54-700 46,751.75 .00 46,751.75 10-54-800 83,833.00 .00 83,833.00 .00 83,833.00 .00 83,833.00 .00 83,833.00 .00 542.39 .00 542.39 .00 542.39 10-55-260 542.39 .00 542.39 10-55-265 50.10 .00 .00 50.10 10-55-310 304.84 .00 304.84 10-60-200 169.85 .00 169.85 10-60-205 101.00 .00 101.00 10-60-220 135.00 .00 135.00 10-60-220 135.00 .00 135.00 10-60-260 291.38 .00 291.38 10-60-260 291.38 .00 291.38 10-60-260 9.58 .00 9.58 10-60-285 725.15 .00 725.15 10-60-280 529.14 .00 529.14 10-60-330 869.41 32.94 836.47 10-60-330 869.41 32.94 836.47 10-60-365 14.60 9.57 5.03 51-21500 .00 44.622.40 44.622.40 51-30-100 45.52 .00 45.52 51-71-200 71.17 .00 71.17 51-71-205 101.00 .00 101.00 51-71-220 600.00 .00 600.00 51-71-220 600.00 .00 600.00 51-71-220 4.861.11 .00 4.861.11 51-71-285 455.60 .00 45.60 39.98 51-71-330 399.58 .00 399.58 51-71-330 422.80 .00 422.80 51-72-200 10.75 51-72-200 10.00 .00 10.75 51-72-200 10.00 .00 23,118.00 51-72-230 422.80 .00 422.80 51-72-250 101.00 .00 10.00 51-72-250 101.00 .00 10.00 51-72-250 101.00 .00 10.75 51-72-200 10.75 51-72-200 10.75 51-72-200 10.75 51-72-200 10.75 51-72-200 10.75 51-72-200 10.75 51-72-200 10.75 51-72-200 10.75 51-72-200 10.75 51-72-200 10.75 51-72-200 10.90 10.90 10.75 51-72-200 10.90 10.90 10.90 10.75 51-72-200 10.75 51-72-200 10.75 51-72-200 10.75 51-72-200 10.90 10.90 10.90 10.75 51-72-20	10-54-280	269.78	.00	269.78
10-54-330	10-54-285	1,192.26	.00	1,192.26
10-54-700	10-54-320	867.35		867.35
10-54-800 83,833.00 .00 83,833.00 10-55-200 88.41 .00 88.41 10-55-260 542.39 .00 542.39 10-55-285 50.10 .00 .50.10 10-55-310 304.84 .00 304.84 10-60-200 169.85 .00 169.85 10-60-205 101.00 .00 171.00 10-60-220 135.00 .00 135.00 10-60-220 174.98 .00 174.98 10-60-260 291.38 .00 291.38 10-60-270 4,097.39 .00 4,097.39 10-60-280 9.58 .00 725.15 10-60-285 725.15 .00 725.15 10-60-285 725.15 .00 725.15 10-60-330 869.41 32.94-836.47 10-60-365 14.60 9.57- 5.03 51-21500 .00 44,622.40 44,622.40 51-30-100 45.52 .00 45.52 51-71-200 71.17 .00 71.17 51-71-205 101.00 .00 101.00 51-71-220 600.00 .00 600.00 51-71-250 613.84 .00 92.00 .00 92.00 51-71-285 455.60 .00 455.81 51-71-380 399.58 .00 92.81 51-71-390 399.58 .00 92.00 .00 92.00 51-71-220 10.00 .00 45.52 .00 45.52 51-71-200 71.17 .00 71.17 51-71-250 613.84 .00 613.84 51-71-260 92.00 .00 92.00 51-71-270 4,861.11 .00 4,861.11 51-71-285 455.60 .00 455.80 51-71-330 399.58 .00 399.58 51-71-330 399.58 .00 399.58 51-71-330 422.80 .00 422.80 51-72-200 10.75 .00 10.75 51-72-200 10.75 .00 10.75 51-72-200 10.75 .00 10.75 51-72-200 10.75 .00 10.79 52-40-200 23.41 .00 23.41 52-240-200 10.100 .00 101.00 51-72-800 6.982.50 .00 6.982.50 51-73-370 1.019.41 .00 1.019.41 52-240-200 10.83 .00 12.95 52-40-200 158.92 .00 158.92 52-40-200 158.92 .00 158.92 52-40-200 158.92 .00 158.92 52-40-200 158.92 .00 158.92 52-40-200 158.92 .00 158.92 52-40-200 10.83 .00 12.95 52-40-200 10.83 .00 12.95 52-40-200 10.83 .00 12.95 52-40-200 10.83 .00 12.95 52-40-200 10.83 .00 12.95 52-40-200 10.83 .00 12.95 52-40-200 10.85 52-4	10-54-330	5,041.94	.00	5,041.94
10-55-200	10-54-700	46,751.75		46,751.75
10-55-260 542.39 .00 542.39 10-55-285 50.10 .00 50.10 10-55-310 304.84 .00 304.84 10-60-205 101.00 .00 169.85 10-60-205 101.00 .00 101.00 10-60-220 135.00 .00 135.00 10-60-260 291.38 .00 291.38 10-60-270 4,097.39 .00 4,097.39 10-60-285 725.15 .00 725.15 10-60-280 9.58 .00 9.58 10-60-281 725.15 .00 725.15 10-60-283 869.41 32.94 836.47 10-60-333 869.41 32.94 836.47 10-60-365 14.60 9.57- 5.03 51-71-200 0 44,622.40- 44,622.40- 44,622.40- 44,622.40- 44,622.40- 44,622.40- 51-71-200 71.17 .00 71.17 51-72-1500 0.0 <t< td=""><td></td><td></td><td></td><td></td></t<>				
10-55-285				
10-55-310 304.84 .00 304.84 10-60-200 169.85 .00 169.85 10-60-205 101.00 .00 101.00 .00 101.00 10-60-220 135.00 .00 135.00 10-60-220 135.00 .00 135.00 10-60-220 135.00 .00 174.98 10-60-260 291.38 .00 291.38 10-60-270 4.097.39 .00 4.097.39 10-60-280 9.58 .00 725.15 .00 725.15 10-60-280 725.15 .00 725.15 10-60-280 529.14 .00 529.14 10-60-330 869.41 32.94 836.47 10-60-330 869.41 32.94 836.47 10-60-365 14.60 9.57 5.03 51-21500 .00 44.622.40 44.622.40 51-30-100 45.52 .00 45.52 51-71-205 101.00 .00 101.00 51-71-220 600.00 .00 600.00 51-71-220 600.00 .00 600.00 51-71-220 600.00 .00 92.00 51-71-270 4.861.11 .00 4.861.11 51-71-285 455.60 .00 455.84 51-71-330 399.58 .00 399.58 51-71-350 5.728.12 .00 455.00 51-72-230 10.75 .00 10.75 51-72-250 101.00 .00 101.00 51-72-250 101.00 .00 23.118.00 51-72-250 101.00 .00 10.75 51-72-250 101.00 .00 10.75 51-72-250 101.00 .00 10.75 51-72-250 101.00 .00 101.05 51-72-250 101.00 .00 101.05 51-72-250 101.00 .00 101.05 51-72-250 101.00 .00 101.05 51-72-250 101.00 .00 101.05 51-72-250 101.00 .00 101.05 51-72-250 101.00 .00 101.05 51-72-250 101.00 .00 101.00 51-72-250 101.00 .00 101.00 51-72-250 101.00 .00 101.00 51-72-250 101.00 .00 101.00 51-72-250 101.00 .00 101.00 51-72-250 101.00 .00 101.00 51-72-250 101.00 .00 101.00 51-72-250 101.00 .00 101.00 51-72-250 101.00 .00 101.00 51-72-250 101.00 .00 101.00 51-72-250 101.00 .00 101.00 51-72-250 101.00 .00 101.00 52-40-220 158.92 .00 158.92 52-40-220 158.92 .00 158.92 52-40-220 158.92 .00 158.92 52-40-220 158.92 .00 158.92 52-40-220 158.92 .00 16.219.90				
10-60-200				
10-60-205 101.00 .00 101.00 10-60-220 135.00 .00 135.00 10-60-250 174.98 .00 .014.98 10-60-260 291.38 .00 .291.38 10-60-270 4,097.39 .00 4,097.39 10-60-280 9.58 .00 .958 10-60-285 725.15 .00 .725.15 10-60-280 529.14 .00 .529.14 10-60-330 869.41 .32.94 .836.47 10-60-365 14.60 9.57- 5.03 51-21500 .00 44,622.40- 44,622.40- 51-30-100 45.52 .00 45.52 51-71-200 71.17 .00 71.17 51-71-220 600.00 .00 600.00 51-71-250 101.00 .00 600.00 51-71-250 613.84 .00 613.84 51-71-270 4.861.11 .00 4.861.11 51-71-230 399.58 .00				
10-60-220 135.00 .00 135.00 10-60-250 174.98 .00 174.98 10-60-260 291.38 .00 291.38 10-60-270 4,097.39 .00 4,097.39 10-60-280 9.58 .00 9.58 10-60-285 725.15 .00 725.15 10-60-290 529.14 .00 529.14 10-60-365 14.60 9.57- 5.03 51-21500 .00 44,622.40- 44,622.40- 51-30-100 45.52 .00 45.52 51-71-205 101.00 .00 101.00 51-71-205 101.00 .00 101.00 51-71-250 613.84 .00 613.84 51-71-260 92.00 .00 92.00 51-71-270 4,861.11 .00 456.60 51-71-330 399.58 .00 399.58 51-71-330 399.58 .00 399.58 51-72-200 10.75 .00				
10-60-250 174.98 .00 174.98 10-60-260 291.38 .00 291.38 10-60-280 9.58 .00 9.58 10-60-285 725.15 .00 725.15 10-60-290 529.14 .00 529.14 10-60-330 869.41 32.94 836.47 10-60-365 14.60 9.57- 5.03 51-21500 .00 44,622.40- 44,622.40- 51-30-100 45.52 .00 45.52 51-71-200 71.17 .00 71.17 51-71-205 101.00 .00 101.00 51-71-206 92.00 .00 600.00 51-71-250 613.84 .00 613.84 51-71-260 92.00 .00 92.00 51-71-330 399.58 .00 399.58 51-71-350 5,728.12 .00 57.28.12 51-72-200 10.75 .00 10.75 51-72-250 101.00 .00 <				
10-60-260 291.38 .00 291.38 10-60-270 4,097.39 .00 4,097.39 10-60-280 9.58 .00 9.58 10-60-285 725.15 .00 725.15 10-60-290 529.14 .00 529.14 10-60-330 869.41 32.94 836.47 10-60-365 14.60 9.57- 5.03 51-21500 .00 44,622.40- 44,622.40- 51-30-100 45.52 .00 45.52 51-71-200 71.17 .00 71.17 51-71-220 600.00 .00 101.00 51-71-220 600.00 .00 600.00 51-71-250 613.84 .00 613.84 51-71-270 4,861.11 .00 455.60 51-71-330 399.58 .00 399.58 51-71-330 399.58 .00 399.58 51-71-300 10.75 .00 10.75 51-72-250 101.00 .00				
10-60-270 4,097.39 .00 4,097.39 10-60-280 9.58 .00 9.58 10-60-285 725.15 .00 725.15 10-60-290 529.14 .00 529.14 10-60-330 869.41 32.94- 836.47 10-60-365 14.60 9.57- 5.03 51-21500 .00 44,622.40- 44,622.40- 51-30-100 45.52 .00 45.52 51-71-200 71.17 .00 71.17 51-71-200 70.17 .00 71.17 51-71-200 70.17 .00 70.10 51-71-200 70.17 .00 71.17 51-71-200 70.17 .00 71.17 51-71-200 70.00 .00 600.00 51-71-250 613.84 .00 613.84 51-71-250 92.00 .00 455.60 51-71-285 455.60 .00 455.60 51-71-285 455.60 .00 4				
10-60-280 9.58 .00 9.58 10-60-285 725.15 .00 725.15 10-60-290 529.14 .00 529.14 10-60-330 869.41 32.94 836.47 10-60-365 14.60 9.57- 5.03 51-21500 .00 44,622.40- 446,22.40- 51-30-100 45.52 .00 45.52 51-71-200 71.17 .00 71.17 51-71-205 101.00 .00 101.00 51-71-220 600.00 .00 600.00 51-71-250 613.84 .00 613.84 51-71-250 69.84 .00 455.60 51-71-270 4,861.11 .00 4,861.11 51-71-285 455.60 .00 455.60 51-71-330 399.58 .00 399.58 51-71-300 391.80 .00 23,118.00 51-72-200 10.75 .00 10.75 51-72-250 101.00 .00				
10-60-285 725.15 .00 725.15 10-60-290 529.14 .00 529.14 10-60-330 869.41 32.94 836.47 10-60-365 14.60 9.57- 5.03 51-21500 .00 44,622.40- 445.22 51-30-100 45.52 .00 45.52 51-71-205 101.00 .00 101.00 51-71-205 101.00 .00 600.00 51-71-220 600.00 .00 600.00 51-71-250 613.84 .00 613.84 51-71-270 4,861.11 .00 4,861.11 51-71-285 455.60 .00 455.60 51-71-330 399.58 .00 399.58 51-71-350 5,728.12 .00 5,728.12 51-71-350 5,728.12 .00 5,728.12 51-72-200 10.75 .00 10.75 51-72-250 101.00 .00 10.941 51-73-270 1,019.41 .00				
10-60-290 529.14 .00 529.14 10-60-330 869.41 32.94- 836.47 10-60-365 14.60 9.57- 5.03 51-21500 .00 44,622.40- 44,622.40- 51-30-100 45.52 .00 45.52 51-71-200 71.17 .00 71.17 51-71-220 600.00 .00 600.00 51-71-220 600.00 .00 600.00 51-71-250 613.84 .00 613.84 51-71-260 92.00 .00 92.00 51-71-270 4,861.11 .00 4,861.11 51-71-330 399.58 .00 399.58 51-71-330 399.58 .00 399.58 51-71-330 399.58 .00 399.58 51-71-330 399.58 .00 399.58 51-71-330 399.58 .00 399.58 51-72-200 10.75 .00 10.75 51-72-200 10.75 .00				
10-60-330 869.41 32.94- 836.47 10-60-365 14.60 9.57- 5.03 51-21500 .00 44,622.40- 44,622.40- 51-30-100 45.52 .00 45.52 51-71-200 71.17 .00 71.17 51-71-205 101.00 .00 101.00 51-71-220 600.00 .00 600.00 51-71-260 92.00 .00 92.00 51-71-270 4,861.11 .00 4,861.11 51-71-330 399.58 .00 399.58 51-71-350 5,728.12 .00 5,728.12 51-71-350 5,728.12 .00 5,728.12 51-72-200 10.75 .00 10.75 51-72-200 10.75 .00 10.75 51-72-250 101.00 .00 10.19.41 51-72-330 422.80 .00 422.80 51-73-270 1,019.41 .00 1,019.41 52-21500 .00 16,219.90- 52-40-205 101.00 .00 101.00				
10-60-365 14.60 9.57- 5.03 51-21500 .00 44,622.40- 44,622.40- 51-30-100 45.52 .00 45.52 51-71-200 71.17 .00 71.17 51-71-205 101.00 .00 600.00 51-71-220 600.00 .00 600.00 51-71-250 613.84 .00 613.84 51-71-260 92.00 .00 92.00 51-71-270 4,861.11 .00 4,861.11 51-71-285 455.60 .00 455.60 51-71-330 399.58 .00 399.58 51-71-350 5,728.12 .00 5,728.12 51-71-350 5,728.12 .00 5,728.12 51-72-200 10.75 .00 10.75 51-72-250 101.00 .00 101.00 51-72-330 422.80 .00 422.80 51-73-270 1,019.41 .00 1,019.41 52-40-200 23.41 .00<				
51-21500 .00 44,622.40- 44,622.40- 51-30-100 45.52 .00 45.52 51-71-200 71.17 .00 71.17 51-71-205 101.00 .00 101.00 51-71-220 600.00 .00 600.00 51-71-250 613.84 .00 613.84 51-71-270 4,861.11 .00 4,861.11 51-71-285 455.60 .00 455.60 51-71-330 399.58 .00 399.58 51-71-330 399.58 .00 399.58 51-71-350 5,728.12 .00 5,728.12 51-72-200 10.75 .00 10.75 51-72-200 10.75 .00 10.00 51-72-330 422.80 .00 422.80 51-72-800 6,982.50 .00 6,982.50 51-73-270 1,019.41 .00 1,019.41 52-40-200 23.41 .00 23.41 52-40-205 101.00 .00<				
51-30-100 45.52 .00 45.52 51-71-200 71.17 .00 71.17 51-71-205 101.00 .00 101.00 51-71-220 600.00 .00 600.00 51-71-250 613.84 .00 613.84 51-71-260 92.00 .00 92.00 51-71-270 4,861.11 .00 4,861.11 51-71-285 455.60 .00 455.60 51-71-330 399.58 .00 399.58 51-71-350 5,728.12 .00 5,728.12 51-71-700 23,118.00 .00 23,118.00 51-72-200 10.75 .00 10.75 51-72-250 101.00 .00 101.00 51-72-330 422.80 .00 422.80 51-72-800 6,982.50 .00 6,982.50 51-73-270 1,019.41 .00 1,019.41 52-40-200 23.41 .00 23.41 52-40-205 101.00 .00 </td <td></td> <td></td> <td></td> <td></td>				
51-71-200 71.17 .00 71.17 51-71-205 101.00 .00 101.00 51-71-220 600.00 .00 600.00 51-71-250 613.84 .00 613.84 51-71-260 92.00 .00 92.00 51-71-270 4,861.11 .00 4,861.11 51-71-285 455.60 .00 455.60 51-71-330 399.58 .00 399.58 51-71-350 5,728.12 .00 5,728.12 51-71-700 23,118.00 .00 23,118.00 51-72-200 10.75 .00 10.75 51-72-250 101.00 .00 101.00 51-72-330 422.80 .00 422.80 51-72-800 6,982.50 .00 6,982.50 51-73-270 1,019.41 .00 1,019.41 52-21500 .00 16,219.90- 52-40-200 23.41 .00 23.41 52-40-205 101.00 .00 101.00 52-40-220 158.92 .00 158.92 <t< td=""><td></td><td></td><td></td><td></td></t<>				
51-71-205 101.00 .00 101.00 51-71-220 600.00 .00 600.00 51-71-250 613.84 .00 613.84 51-71-260 92.00 .00 92.00 51-71-270 4,861.11 .00 4,861.11 51-71-285 455.60 .00 455.60 51-71-330 399.58 .00 399.58 51-71-350 5,728.12 .00 5,728.12 51-71-700 23,118.00 .00 23,118.00 51-72-200 10.75 .00 10.75 51-72-250 101.00 .00 101.00 51-72-330 422.80 .00 422.80 51-72-800 6,982.50 .00 6,982.50 51-73-270 1,019.41 .00 1,019.41 52-21500 .00 16,219.90- 16,219.90- 52-40-200 23.41 .00 23.41 52-40-250 402.77 .00 402.77 52-40-250 402.77				
51-71-220 600.00 .00 600.00 51-71-250 613.84 .00 613.84 51-71-260 92.00 .00 92.00 51-71-270 4,861.11 .00 4,861.11 51-71-285 455.60 .00 455.60 51-71-330 399.58 .00 399.58 51-71-350 5,728.12 .00 5,728.12 51-71-700 23,118.00 .00 23,118.00 51-72-200 10.75 .00 10.75 51-72-250 101.00 .00 101.00 51-72-330 422.80 .00 422.80 51-72-800 6,982.50 .00 6,982.50 51-73-270 1,019.41 .00 1,019.41 52-40-200 23.41 .00 23.41 52-40-205 101.00 .00 101.00 52-40-205 101.00 .00 101.00 52-40-205 101.00 .00 101.83 52-40-250 402.77 .00 402.77 52-40-260 101.83 .00 260.03<				
51-71-250 613.84 .00 613.84 51-71-260 92.00 .00 92.00 51-71-270 4,861.11 .00 4,861.11 51-71-285 455.60 .00 455.60 51-71-330 399.58 .00 399.58 51-71-350 5,728.12 .00 5,728.12 51-71-700 23,118.00 .00 23,118.00 51-72-200 10.75 .00 10.75 51-72-250 101.00 .00 101.00 51-72-330 422.80 .00 422.80 51-72-800 6,982.50 .00 6,982.50 51-73-270 1,019.41 .00 1,019.41 52-40-200 23.41 .00 23.41 52-40-205 101.00 .00 101.00 52-40-205 101.00 .00 101.00 52-40-206 158.92 .00 158.92 52-40-250 402.77 .00 402.77 52-40-260 101.83 .00 101.83 52-40-285 441.26 .00 441.26<				
51-71-270 4,861.11 .00 4,861.11 51-71-285 455.60 .00 455.60 51-71-330 399.58 .00 399.58 51-71-350 5,728.12 .00 5,728.12 51-71-700 23,118.00 .00 23,118.00 51-72-200 10.75 .00 10.75 51-72-250 101.00 .00 101.00 51-72-330 422.80 .00 422.80 51-72-800 6,982.50 .00 6,982.50 51-73-270 1,019.41 .00 1,019.41 52-21500 .00 16,219.90- 16,219.90- 52-40-200 23.41 .00 23.41 52-40-205 101.00 .00 101.00 52-40-20 158.92 .00 158.92 52-40-250 402.77 .00 402.77 52-40-260 101.83 .00 101.83 52-40-270 260.03 .00 260.03 52-40-285 441.26 .00 441.26 52-40-330 92.88 .00	51-71-250			
51-71-285 455.60 .00 455.60 51-71-330 399.58 .00 399.58 51-71-350 5,728.12 .00 5,728.12 51-71-700 23,118.00 .00 23,118.00 51-72-200 10.75 .00 10.75 51-72-250 101.00 .00 101.00 51-72-330 422.80 .00 422.80 51-72-800 6,982.50 .00 6,982.50 51-73-270 1,019.41 .00 1,019.41 52-21500 .00 16,219.90- 16,219.90- 52-40-200 23.41 .00 23.41 52-40-205 101.00 .00 101.00 52-40-205 101.00 .00 101.83 52-40-220 158.92 .00 158.92 52-40-250 402.77 .00 402.77 52-40-260 101.83 .00 101.83 52-40-270 260.03 .00 260.03 52-40-285 441.26 .00 441.26 52-40-330 92.88 .00 92.	51-71-260	92.00	.00	92.00
51-71-330 399.58 .00 399.58 51-71-350 5,728.12 .00 5,728.12 51-71-700 23,118.00 .00 23,118.00 51-72-200 10.75 .00 10.75 51-72-250 101.00 .00 101.00 51-72-330 422.80 .00 422.80 51-72-800 6,982.50 .00 6,982.50 51-73-270 1,019.41 .00 1,019.41 52-21500 .00 16,219.90- 16,219.90- 52-40-200 23.41 .00 23.41 52-40-205 101.00 .00 101.00 52-40-220 158.92 .00 158.92 52-40-250 402.77 .00 402.77 52-40-260 101.83 .00 101.83 52-40-270 260.03 .00 260.03 52-40-285 441.26 .00 441.26 52-40-330 92.88 .00 92.88 52-40-410 12,985.80 .00 12,985.80 52-40-700 1,652.00 .00	51-71-270	4,861.11	.00	4,861.11
51-71-350 5,728.12 .00 5,728.12 51-71-700 23,118.00 .00 23,118.00 51-72-200 10.75 .00 10.75 51-72-250 101.00 .00 101.00 51-72-330 422.80 .00 422.80 51-72-800 6,982.50 .00 6,982.50 51-73-270 1,019.41 .00 1,019.41 52-21500 .00 16,219.90- 16,219.90- 52-40-200 23.41 .00 23.41 52-40-205 101.00 .00 101.00 52-40-20 158.92 .00 158.92 52-40-20 158.92 .00 402.77 52-40-250 402.77 .00 402.77 52-40-260 101.83 .00 101.83 52-40-270 260.03 .00 260.03 52-40-285 441.26 .00 441.26 52-40-330 92.88 .00 92.88 52-40-410 12,985.80 .00 12,985.80 52-40-700 1,652.00 .00 <t< td=""><td>51-71-285</td><td>455.60</td><td>.00</td><td>455.60</td></t<>	51-71-285	455.60	.00	455.60
51-71-700 23,118.00 .00 23,118.00 51-72-200 10.75 .00 10.75 51-72-250 101.00 .00 101.00 51-72-330 422.80 .00 422.80 51-72-800 6,982.50 .00 6,982.50 51-73-270 1,019.41 .00 1,019.41 52-21500 .00 16,219.90- 16,219.90- 52-40-200 23.41 .00 23.41 52-40-205 101.00 .00 101.00 52-40-20 158.92 .00 158.92 52-40-250 402.77 .00 402.77 52-40-260 101.83 .00 101.83 52-40-270 260.03 .00 260.03 52-40-285 441.26 .00 441.26 52-40-330 92.88 .00 92.88 52-40-410 12,985.80 .00 12,985.80 52-40-700 1,652.00 .00 1,652.00 53-21500 .00 36,590.85- 36,590.85-	51-71-330	399.58	.00	399.58
51-72-200 10.75 .00 10.75 51-72-250 101.00 .00 101.00 51-72-330 422.80 .00 422.80 51-72-800 6,982.50 .00 6,982.50 51-73-270 1,019.41 .00 1,019.41 52-21500 .00 16,219.90- 16,219.90- 52-40-200 23.41 .00 23.41 52-40-205 101.00 .00 101.00 52-40-220 158.92 .00 158.92 52-40-250 402.77 .00 402.77 52-40-260 101.83 .00 101.83 52-40-270 260.03 .00 260.03 52-40-285 441.26 .00 441.26 52-40-330 92.88 .00 92.88 52-40-410 12,985.80 .00 12,985.80 52-40-700 1,652.00 .00 1,652.00 53-21500 .00 36,590.85- 36,590.85-	51-71-350	5,728.12	.00	5,728.12
51-72-250 101.00 .00 101.00 51-72-330 422.80 .00 422.80 51-72-800 6,982.50 .00 6,982.50 51-73-270 1,019.41 .00 1,019.41 52-21500 .00 16,219.90- 16,219.90- 52-40-200 23.41 .00 23.41 52-40-205 101.00 .00 101.00 52-40-220 158.92 .00 158.92 52-40-250 402.77 .00 402.77 52-40-260 101.83 .00 101.83 52-40-270 260.03 .00 260.03 52-40-285 441.26 .00 441.26 52-40-330 92.88 .00 92.88 52-40-410 12,985.80 .00 12,985.80 52-40-700 1,652.00 .00 1,652.00 53-21500 .00 36,590.85- 36,590.85-	51-71-700	23,118.00	.00	23,118.00
51-72-330 422.80 .00 422.80 51-72-800 6,982.50 .00 6,982.50 51-73-270 1,019.41 .00 1,019.41 52-21500 .00 16,219.90- 16,219.90- 52-40-200 23.41 .00 23.41 52-40-205 101.00 .00 101.00 52-40-220 158.92 .00 158.92 52-40-250 402.77 .00 402.77 52-40-260 101.83 .00 101.83 52-40-270 260.03 .00 260.03 52-40-285 441.26 .00 441.26 52-40-330 92.88 .00 92.88 52-40-410 12,985.80 .00 12,985.80 52-40-700 1,652.00 .00 1,652.00 53-21500 .00 36,590.85- 36,590.85-	51-72-200	10.75	.00	10.75
51-72-800 6,982.50 .00 6,982.50 51-73-270 1,019.41 .00 1,019.41 52-21500 .00 16,219.90- 16,219.90- 52-40-200 23.41 .00 23.41 52-40-205 101.00 .00 101.00 52-40-220 158.92 .00 158.92 52-40-250 402.77 .00 402.77 52-40-260 101.83 .00 101.83 52-40-270 260.03 .00 260.03 52-40-285 441.26 .00 441.26 52-40-330 92.88 .00 92.88 52-40-410 12,985.80 .00 12,985.80 52-40-700 1,652.00 .00 1,652.00 53-21500 .00 36,590.85- 36,590.85-	51-72-250	101.00	.00	101.00
51-73-270 1,019.41 .00 1,019.41 52-21500 .00 16,219.90- 16,219.90- 52-40-200 23.41 .00 23.41 52-40-205 101.00 .00 101.00 52-40-220 158.92 .00 158.92 52-40-250 402.77 .00 402.77 52-40-260 101.83 .00 101.83 52-40-270 260.03 .00 260.03 52-40-285 441.26 .00 441.26 52-40-330 92.88 .00 92.88 52-40-410 12,985.80 .00 12,985.80 52-40-700 1,652.00 .00 1,652.00 53-21500 .00 36,590.85- 36,590.85-	51-72-330		.00	
52-21500 .00 16,219.90- 16,219.90- 52-40-200 23.41 .00 23.41 52-40-205 101.00 .00 101.00 52-40-220 158.92 .00 158.92 52-40-250 402.77 .00 402.77 52-40-260 101.83 .00 101.83 52-40-270 260.03 .00 260.03 52-40-285 441.26 .00 441.26 52-40-330 92.88 .00 92.88 52-40-410 12,985.80 .00 12,985.80 52-40-700 1,652.00 .00 1,652.00 53-21500 .00 36,590.85- 36,590.85-	51-72-800	6,982.50		6,982.50
52-40-200 23.41 .00 23.41 52-40-205 101.00 .00 101.00 52-40-220 158.92 .00 158.92 52-40-250 402.77 .00 402.77 52-40-260 101.83 .00 101.83 52-40-270 260.03 .00 260.03 52-40-285 441.26 .00 441.26 52-40-330 92.88 .00 92.88 52-40-410 12,985.80 .00 12,985.80 52-40-700 1,652.00 .00 1,652.00 53-21500 .00 36,590.85- 36,590.85-	51-73-270			
52-40-205 101.00 .00 101.00 52-40-220 158.92 .00 158.92 52-40-250 402.77 .00 402.77 52-40-260 101.83 .00 101.83 52-40-270 260.03 .00 260.03 52-40-285 441.26 .00 441.26 52-40-330 92.88 .00 92.88 52-40-410 12,985.80 .00 12,985.80 52-40-700 1,652.00 .00 1,652.00 53-21500 .00 36,590.85- 36,590.85-				
52-40-220 158.92 .00 158.92 52-40-250 402.77 .00 402.77 52-40-260 101.83 .00 101.83 52-40-270 260.03 .00 260.03 52-40-285 441.26 .00 441.26 52-40-330 92.88 .00 92.88 52-40-410 12,985.80 .00 12,985.80 52-40-700 1,652.00 .00 1,652.00 53-21500 .00 36,590.85- 36,590.85-				
52-40-250 402.77 .00 402.77 52-40-260 101.83 .00 101.83 52-40-270 260.03 .00 260.03 52-40-285 441.26 .00 441.26 52-40-330 92.88 .00 92.88 52-40-410 12,985.80 .00 12,985.80 52-40-700 1,652.00 .00 1,652.00 53-21500 .00 36,590.85- 36,590.85-				
52-40-260 101.83 .00 101.83 52-40-270 260.03 .00 260.03 52-40-285 441.26 .00 441.26 52-40-330 92.88 .00 92.88 52-40-410 12,985.80 .00 12,985.80 52-40-700 1,652.00 .00 1,652.00 53-21500 .00 36,590.85- 36,590.85-				
52-40-270 260.03 .00 260.03 52-40-285 441.26 .00 441.26 52-40-330 92.88 .00 92.88 52-40-410 12,985.80 .00 12,985.80 52-40-700 1,652.00 .00 1,652.00 53-21500 .00 36,590.85- 36,590.85-				
52-40-285 441.26 .00 441.26 52-40-330 92.88 .00 92.88 52-40-410 12,985.80 .00 12,985.80 52-40-700 1,652.00 .00 1,652.00 53-21500 .00 36,590.85- 36,590.85-				
52-40-330 92.88 .00 92.88 52-40-410 12,985.80 .00 12,985.80 52-40-700 1,652.00 .00 1,652.00 53-21500 .00 36,590.85- 36,590.85-				
52-40-410 12,985.80 .00 12,985.80 52-40-700 1,652.00 .00 1,652.00 53-21500 .00 36,590.85- 36,590.85-				
52-40-700 1,652.00 .00 1,652.00 53-21500 .00 36,590.85- 36,590.85-				
53-21500 .00 36,590.85- 36,590.85-				
00- 10-200				
	33-10-200	40.00	.00	70.00

Proof	Credit	Debit	GL Account
115.99	.00	115.99	53-40-205
85.00	.00	85.00	53-40-220
288.62	.00	288.62	53-40-250
809.65	.00	809.65	53-40-260
3,871.88	.00	3,871.88	53-40-270
596.96	.00	596.96	53-40-285
1,178.10	.00	1,178.10	53-40-290
20.99	.00	20.99	53-40-320
260.32	.00	260.32	53-40-330
815.98	.00	815.98	53-40-350
28,504.00	.00	28,504.00	53-40-800
7,412.34-	7,412.34-	.00	71-21500
23.41	.00	23.41	71-40-200
101.00	.00	101.00	71-40-205
180.42	.00	180.42	71-40-250
1,222.67	.00	1,222.67	71-40-260
3,384.84	.00	3,384.84	71-40-270
2,500.00	.00	2,500.00	71-40-700
36,145.28-	36,213.80-	68.52	73-21500
10.75	.00	10.75	73-40-220
3,914.00	68.52-	3,982.52	73-40-250
32,220.53	.00	32,220.53	73-40-700
10.75-	10.75-	.00	76-21500
10.75	.00	10.75	76-40-220
.00	564,373.67-	564,373.67	rand Totals:

July 13, 2021 ***APPROVED CHECK REGISTER***

Mayor: ANDY SHAFFER
City Council: TREY ROBIE
RICH GARNER
LUKE GEER
ALISA GRANGER
KEELY ELLIS
TIM WEBBER
own Manager: LISA PIERING

Report Criteria:

Report type: Invoice detail

Town Clerk/Treasurer: MARYBEL COX



Operating Agreement between Chevron and the Town of Rangely Concerning Chevron's Potable Water Distribution System Services

The Town of Rangely, a Colorado statutory town, 209 E. Main Street, Rangely CO 81648 ("TOR") and Chevron U.S.A. Inc., a Pennsylvania corporation, with a mailing address at 15 Smith Road, Midland, Texas 79707 ("Chevron") the owner and operator of the Chevron Consecutive Potable Water System ("Chevron Water System") enter into this Agreement as of the date of the last signature below.

<u>Recitals</u>

- A. TOR operates TOR's drinking water facilities, in accordance with Colorado's drinking water regulations, to wit: 5 CCR 1003-2 (Regulation No. 100 WATER AND WASTEWATER FACILITY OPERATORS' CERTIFICATION REQUIREMENTS ("Reg 100") and 5 CCR 1002-11 (Regulation No. 11 COLORADO PRIMARY DRINKING WATER REGULATIONS ("Reg 11");
- B. To fulfill TOR's responsibilities under Reg 100 and Reg 11, TOR currently employs "Certified Operators," as defined in Reg 100, to operate TOR's domestic drinking water treatment and distribution facilities.
- C. Chevron owns and operates its own domestic drinking water distribution facilities and desires to contract with TOR for TOR to provide routine operational services through TOR's Certified Operators for Chevron's Water System.
- D. These same parties entered into an agreement dated November 20, 2020, whereby Chevron's System is a "consecutive system" to TOR's public water system; that agreement sets forth rights and responsibilities pursuant to Colorado and federal laws and regulations.
- E. In accordance with the terms of this Agreement, TOR is willing to assist Chevron by providing TOR's Certified Operators to provide routine operational services for Chevron's System, in compliance with Reg 100 and Reg 11.
- F. Per Reg 100.4, Chevron's System is classified as a Class 1distribution system.
- G. Chevron's representatives have determined that it is in the interests of Chevron to contract with TOR as set forth herein.
- H. Based on the representations made by Chevron to TOR, TOR's Town Council finds that it is in the interests of TOR to assist Chevron as set forth herein; and

NOW THEREFORE, in consideration of the mutual promises and covenants herein contained, the Parties agree as follows:

1. The above Recitals are substantive provisions of this Agreement, as though set forth in

full below.

- 2. The "System" consists of those facilities that comprise Chevron's Water System, as shown on the diagram attached as Exhibit A. Note: Notwithstanding other provisions herein, this Agreement is not effective until Exhibit A is in fact attached hereto.
- 3. Notwithstanding any contrary provision herein, Chevron's System is and shall remain owned by and the property of Chevron, which shall continue to be legally and operationally responsible for the operation and maintenance thereof in compliance with industry standards (as expressed by Reg 100) and any other applicable Colorado regulations.
- 4. Chevron agrees to abide by and conform to all applicable rules and regulations with respect to distribution and provision of potable water and agrees that its duties in this regard are independent of any duty of any Certified Operator to inform Chevron about applicable regulations and industry standards, as understood by a Certified Operator. Chevron and the Town understand and accept that Certified Operators in responsible charge ("ORC") are responsible for the operation and maintenance of Chevron's System and for understanding the requirements of the applicable permits, laws and regulations; however, the parties also agree that Chevron's involved employees are also duty-bound to understand and comply with applicable regulations and standards. The Town's ORCs who are assigned to the Chevron System must have supervisory authority over operation of Chevron's Water System, and authority to delegate to Chevron employees. Chevron agrees that its employees shall abide by the reasonable directions and guidance given by the ORCs regarding operation of Chevron's Water System, for example:
 - a. Controlling, supervising or actively participating in the planning, operation and maintenance of Chevron's Water System.
 - b. Making process control and system integrity decisions on the operation and maintenance of Chevron's Water System.
 - c. Making decisions and initiating actions regarding the operation of Chevron's Water System.
 - d. Inspecting and testing new, modified, or repaired Chevron's Water System's facilities prior to placing or returning such facilities into service.
 - e. Developing maintenance programs; and
 - f. Developing and maintaining the written operating plan as described in section 100.11.6 of Reg 100.

Chevron further agrees that, upon notice by TOR operators that actions taken are not appropriate or result in noncompliance, Chevron will take actions to return to compliance within 48 hours, or as soon as reasonably practicable with notice to TOR that 48 hours is not possible, and failure to do so may result in termination of this agreement.

5. TOR Services

- a. TOR agrees that its Certified Operators shall exercise their reasonable professional judgment in providing the services described herein.
- b. TOR, through one or more of its Certified Operators, shall assume the routine operational

responsibilities for Chevron's Water System, including the following:

- i. Performing service calls to Chevron's Water System at least once a per week, or as needed.
- ii. Assisting Chevron's designee(s) in maintaining lawful system operation and management, testing and record keeping duties, including creation of a Written Operating Plan as required by Reg 100, reviewing all data collected as part of compliance prior to submittal to the State, and providing or discussing other information, procedures, and requirements with Chevron's designees.
- iii. Notifying Chevron's designee of any needed equipment repairs, replacements, non-routine maintenance, and supplies.
- iv. Collecting and delivering scheduled drinking water samples to certified lab(s)
 recommended by a Certified Operator, as required by the State of Colorado at such
 times as are required by the State;
- v. Providing consulting reports on an as needed basis to Chevron's designee.
- c. The Certified Operators shall devote such time and attention as shall be required for the competent implementation of the Certified Operator's duties as set forth in this Agreement and under Colorado law.
- d. TOR shall not be entitled to payment for more than thirty (30) hours of Certified Operators services in any calendar month for the first 6 months of operations under this Agreement, and twenty (20) hours per month thereafter without prior authorization in writing (which may be via text message or email) from a Chevron designee.
- 6. <u>Chevron's Payments to TOR; Duty to Specify Local Designee</u>. In accordance with TOR's billings, once each calendar month within 30 days after TOR has emailed the billing to Chevron's designee, Chevron shall deliver payment in full to TOR to compensate, or reimburse as the case may be, TOR for services rendered hereunder, including:
 - a. All time spent by TOR's Certified Operator(s), according to daily logs kept by the Certified Operators, applicable portions of which shall be included by TOR with each monthly billing statement to Chevron's designee.
 - All amounts paid by TOR as directed by a Certified Operator on behalf of Chevron relating to the services provided by TOR or paid in order to keep Chevron's System in compliance with applicable laws and regulations, in the reasonable judgment of the Certified Operator(s); and
 - c. For delivering time sensitive samples, as reasonably determined by the Certified Operator(s). TOR notes that such deliveries should be relatively infrequent.

- d. Payment. In exchange for the performance of the duties described herein by TOR's Certified Operators, Chevron shall pay TOR the sum of \$90.00 per hour or portion thereof, which includes costs associated with the use of TOR vehicles. TOR shall invoice Chevron monthly in arrears of the services provided. Chevron shall pay each such invoice within 30 days of delivery (by mail or email) to a Chevron designee. If Chevron does not pay within 30 days, TOR may charge a late fee of five percent (5%) for each month or portion thereof that a bill is not timely paid and may impose delinquent interest of 1½ percent per month. If TOR does not timely receive any such payment within sixty (60) days, it may give written notice of intent to terminate; however, TOR agrees to continue to provide its Certified Operator's services at Chevron's request for up to 60 days following delivering of the notice of intent to terminate. During said up-to-sixty days the hourly rate paid for ORC time shall be \$150.00 per hour instead of the ordinary hourly rate of \$90.00. In no event may TOR terminate this agreement for nonpayment so long as Chevron makes full payment on any amount owed, including late fees and interest, within 90 days.
- e. If Certified Operator(s) are required to provide services outside of TOR's normal business hours ("emergency call"), Chevron agrees to pay for those services at 1.5 times the base \$90.00 per hour rate, Chevron agrees that TOR will be paid for at least two hours for each emergency call.
- f. TOR agrees to make available a Certified Operator(s) for additional hours of service if unforeseen events require his/her/their participation, in order to maintain Chevron's System in compliance; such additional charges will be billed at the ordinary hourly rate of \$90, except as provided in 6(d) and (e).
- g. Payment for Additional Duties. In the event that additional duties or services are required of TOR in the routine maintenance of the Chevron's System beyond those described in this Agreement, Chevron will pay TOR for such hours of service at the same base rate. Except in the case of emergency as reasonably determined by a Certified Operator or Chevron's designee, TOR shall notify Chevron_in advance of providing any such additional services and shall obtain a Chevron designee's written approval (which may be via text or email) prior to commencement of such additional services or duties.
- h. <u>Duty to Designate Local Chevron Representative.</u> Chevron hereby names the following persons as Chevron's autorized designees hereunder; Chevron agrees to name replacement designee(s) whenever a previously named designee is no longer available or fails to act or respond to an ORC or Certified Operator, to wit:

Name of Designee:	
Email:	
Mobile Telephone:	

<u>i.</u> If, for whatever reason, TOR or a Certified Operator is unable to obtain input or a decision of a Designee despite reasonable efforts to do so, TOR and its Certified Operator(s) are, notwithstanding any other provision herein, authorized to take such actions as reasonably required to stay in compliance with applicable State and federal regulations and requirement.

- 7. No Power to Act. Except as specifically provided herein or as otherwise agreed in writing between the parties, TOR shall have no authority, right, power or ability to create any contract or obligation binding on Chevron without written approval of a Chevron designee (which may be via text or email), nor shall TOR or any Certified Operator hold itself or him- or herself out as having any such authority, right, power or ability.
- 8. Repair of System. Neither TOR nor any Certified Operator shall be liable or responsible for the faulty repair or replacement of any or all of Chevron's System, unless Chevron proves by a preponderance of evidence that an alleged faulty repair or replacement is due to the negligent act ("wrongful act") of a Certified Operator or other TOR employee. Chevron agrees that any failure of any aspect or portion of Chevron's System of which a Certified Operator becomes reasonably aware of through routine checks or should have become reasonably aware of through routine checks, is the responsibility of Chevron, and Chevron has the sole liability therefor, in the absence of a proven wrongful act. However, each Certified Operator has the duty to inform Chevron designee within a period of time that is reasonable under the circumstances according to the need, and in no event more than 24 hours, if such Certified Operator has actual knowledge of an impending failure or impending need for repairs or other reasonable actions.
- 9. <u>Costs.</u> Chevron shall procure all materials, supplies and outside services necessary to carry out its obligations and duties reasonably required under this Agreement and the costs thereof which are incurred for work under this Agreement shall be paid by Chevron. In the event that Chevron fails to procure items necessary, in the reasonable judgment of the Certified Operator, to maintain compliance, TOR shall procure such necessary items and Chevron shall reimburse TOR as outlined in 5.d above.
- 10. <u>Employees of TOR.</u> Chevron agrees that TOR may assign any of its Certified Operators to fulfill TOR's duties and obligations under this Agreement, and TOR agrees that Chevron is in no way responsible for the wages or compensation or benefits of such TOR employees.
- 11. <u>Independent Contractor Status.</u> The parties stipulate and agree that TOR and its Certified Operators are not partners, joint venturers, owners or employees of Chevron, but that TOR is solely acting under the Agreement as an independent contractor, as defined by Colorado law and the Certified Operators are and shall remain at all times employees of TOR.
- 12. <u>Licenses and Conformance to Laws.</u> TOR agrees that it is responsible to and shall perform the duties and services set forth in this Agreement in compliance with all applicable federal and state laws and regulations, which includes, at TOR's expense while this Agreement is in effect, seeing that TOR's assigned Certified Operators have in effect all required certifications and licenses that are required for the services provided to Chevron with respect to Chevron's System.
- 13. <u>Indemnification. Hold Harmless</u>. Except to the extent caused or contributed to by TOR's sole, joint or concurrent negligence, to the fullest extent otherwise permitted by law, Chevron hereby agrees that it shall indemnify and hold TOR (and its employees, agents officials and

Council members) harmless from and against administrative and judicial claims, damages, losses and expenses made by any person including Chevron (and Chevron's employees, officers, directors, agents and shareholders), arising out of the acts or omissions of Chevron or Chevron's employees, officers, shareholders, directors and/or agents.

14. The parties stipulate and agree that no provision of this Agreement shall be construed or applied in a way to obviate all defenses and protections of TOR under Colorado's Governmental Immunity Act, C.R.S. § 24-10-101, et seq.

15. Insurance

- a. TOR shall, at no cost to Chevron, maintain in full force and effect during this Agreement its existing insurance coverages provided by the Colorado Intergovernmental Risk Sharing Agency (CIRSA), and shall provide to Chevron a copy of a Certificate of Insurance at any time upon request. TOR represents that TOR's current CIRSA/Pinnacol insurance provides for these coverages: \$10 million for Commercial General Liability, \$5 million automotive liability, and \$1 million worker's compensation per each accident/employee.
- b. Chevron shall, at no cost to TOR, maintain in full force and effect during this Agreement and for at least three years following termination or expiration of this Agreement, coverages and limits that are equal to or better than those currently provided to TOR by CIRSA.
- c. Chevron agrees to provide to TOR's Town Manager, before TOR is obligated to begin providing services hereunder, a copy of Chevron's Certificate of Insurance, and proof that the TOR is named as an additional insured under Chevron's insurance and that Chevron's insurance coverages cannot be terminated or cancelled without TOR first receiving written notice at least thirty calendar days prior to any such termination or cancellation.
- 16. Non-Disclosure of Information. Except as required by an administrative agency with jurisdiction or a court's order, Colorado's Open Records statutes or other applicable law, or by the Water Quality Control Division of the Colorado Department of Public Health and Environment (the "Division"), TOR (for itself and its Council members, officials, agents and employees) agrees that it will not voluntarily at any time, whether during or subsequent to the terms of this Agreement, either directly or indirectly, divulge, disclose or reveal to any person, firm or corporation other than Chevron in any manner whatsoever any information of any kind, nature or description concerning any matters affecting or relating to activities of Chevron or Chevron's System.
- 17. <u>Tools of Trade</u>. Chevron agrees to provide the Certified Operators the tools, equipment and materials, at Chevron's System, reasonably necessary as determined by the Certified Operator(s) in order for TOR and its Certified Operators to fulfill its and their duties under this Agreement.
- 18. <u>Return of Files.</u> To the extent authorized by law and the Division, upon termination of this Agreement, TOR shall promptly return to Chevron all materials, supplies, documents or other papers in its possession that are the property of Chevron.

- 19. <u>Term.</u> Notwithstanding the dates this Agreement is signed, the parties agree that this Agreement is effective as of date that TOR began providing the services of its Certified Operators to Chevron.
- 20. <u>Notice of Termination.</u> Either party may terminate this Agreement without cause being stated by delivery, via certified or registered U.S. Mail, of written notice with such termination to be effective no less than sixty (60) days after delivery of such notice.

21. Notices

a. All notices shall be given to the persons at the addresses as follows:

Town of Rangely - Don Reed, Utilities Supervisor

209 E. Main Street Rangely, CO 81648

Email:

dreed@rangelyco.gov

Phone (970) 675-2221 Fax (970) 675-8471

Chevron Spencer Shotts, Facilities Engineer

CHEVRON U.S.A. INC. 100 Chevron Road, Rangely, CO 81648

Email: SpencerShotts@Chevron.com

Phone (970) 675-3714 Fax (970) 675-1234

Chevron – Lee Smitherman, Land Representative CHEVRON U.S.A. INC. 6301 Deauville Blvd Midland, TX 79706

Email: <u>Lee.Smitherman@Chevron.com</u>

Phone: (432) 687-7377 Fax: (432) 848-3800

- b. Other written notices, as provided for by other paragraphs and sections of this agreement may be sent by text message or email (if sent with a delivery receipt).
- 22. <u>Arbitration</u>. The parties hereby stipulate and agree that any and all disputes or disagreement relating to the interpretation of the content, extent, or applicability of this Agreement or any claims by either party against the other relating to any of the duties, services, invoices, payments or other matters reasonably arising out of this Agreement shall be immediately arbitrated, pursuant to the following:
 - a. By executing this Agreement, the Parties consent to the venue and jurisdiction of any dispute

- resolution proceeding in Rio Blanco County, State of Colorado, or such other venue that is mutually agreed upon by the Parties.
- b. In no event shall a demand for arbitration be made after the date when the institution of legal or equitable proceedings based on the claim would be barred by the applicable statute of limitations. For statute of limitations purposes, receipt of a written demand for arbitration by the person or entity administering the arbitration shall constitute the institution of legal or equitable proceedings based on the claim.
- c. Either party may submit any dispute between the parties to an arbitrator to resolve the dispute.
- d. If the parties cannot agree on an arbitrator within ten business days of written notice of a dispute having been given to the other party (the "Dispute Notice"), each party shall provide written notice to the other party of the name of a nominee (the "Nominee Notice") to serve as the arbitrator.
- e. If the parties cannot agree to select one of the two names provided in the Nominee Notices within fifteen business days of the Dispute Notice, the parties' nominees shall themselves pick a third, agreed-upon arbitrator who will then serve to hear the dispute.
- f. The parties agree that a proper arbitrator for this Agreement must be either an attorney licensed in Colorado, or a retired Colorado County or District court judge, or another person with equivalent technical expertise and experience.
- g. The arbitrator shall establish such rules and procedures as s/he determines are fair, economical and conducive to reaching a fair and reasonable decision.
- h. The arbitrator's decisions as to rules and procedures and his/her final decision(s) shall be final and not appealable. The arbitration costs shall be borne by the parties as determined by the arbitrator; however, the arbitrator shall be guided by the principle that the prevailing party shall be entitled to receive from the other party reasonable expenses, attorneys' fees, and costs.
- 22. <u>Illegal Aliens Public Contracts for Services.</u> Chevron certifies that Chevron shall comply with the provisions of Section 8-17.5-101, *et seq.*, C.R.S. Chevron shall not knowingly employ or contract with an illegal alien to perform work under this Agreement or enter into an agreement with a subcontractor that knowingly employs or contracts with an illegal alien. Chevron represents, warrants, and agrees that it (a) has verified that it does not employ any illegal aliens, through participation in the Basic Pilot Employment Verification Program administered by the Social Security Administration and Department of Homeland Security, or (b) otherwise will comply with the requirements of Section 8-17.5-101(2)(b)(I), C.R.S. Chevron shall use Basic Pilot Program

Procedures to undertake pre-employment screening of job applicants while this contract is being performed. If Chevron obtains actual knowledge that any of its subcontractors performing work arising out of this Agreement knowingly employs or contracts with an illegal alien, Chevron shall: (i) notify the subcontractor and TOR within three days that Chevron has actual knowledge that its subcontractor is employing or contracting with an illegal alien; and (ii) terminate the subcontract with the subcontractor if within three days of receiving such notice, the subcontractor does not stop employing or contracting with the illegal alien, unless the subcontractor provides information to establish that the subcontractor has not knowingly employed or contracted with an illegal alien. Chevron shall comply with all reasonable requests made in the course of an investigation by the Colorado Department of Labor and Employment. If Chevron fails to comply with any requirement of this provision or Section 8-17.5-101, et seq., C.R.S., TOR may terminate this Agreement for breach and Chevron shall be liable for actual and consequential damages to TOR.

- 23. <u>Non-Solicitation of TOR Employees.</u> During the term of this Agreement and for a period of two (2) years thereafter, Chevron will not, either on its own behalf or that of another person, firm or corporation, solicit for employment or as an independent contractor performing Certified Operator services, any TOR Certified Operators who were employed during the term of this Agreement.
- 24. Other Provisions. The Parties further acknowledge and agree to the follow material provisions of this agreement:
 - a. They have carefully read this entire Agreement and have consulted satisfactorily with legal counsel as they deem appropriate, know the contents hereof, and sign this Agreement voluntarily, personally understanding all consequences and effects.
 - b. This Agreement, including all documents referenced and contemplated hereund*er*, represents the entire agreement among the Parties. No additional promise or agreement has been made as consideration for this Agreement, and the signing hereof has not been induced by any representations which are not fully set forth in this Agreement.
 - c. The Parties represent and warrant that they have not assigned, transferred, sold, or hypothecated any claims against each other to any other person or entity.
 - d. All promises, obligations, duties and representations made or contained in this Agreement shall survive the termination and expiration of this Agreement.
 - e. This Agreement binds each party and any successors and assigns of a party and shall inure to the benefit of each party and their successors and assigns.
 - f. This Agreement may be executed in two or more counterparts, each of which shall be deemed an original, and it shall not be necessary in making proof of this Agreement to account for more than one counterpart. Facsimile and electronic signatures shall be binding.
 - g. This Agreement and its interpretation shall be governed by the laws of the State of Colorado. Any disputes arising hereunder shall be arbitrated or litigated in the County of Rio Blanco, and State of Colorado, as the exclusive venue for any such proceeding.
 - h. The rule that ambiguities in agreements shall be construed against the drafter shall have no application to this Agreement; the parties stipulate that each has participated in the drafting hereof to the extent deemed necessary by the respective party.

Chevron U.S.A., Inc.

Ву:			
Nick Brock, Attorney	in Fact		
Signed onda	y of, 20	021	
Town of Rangely, CO)		
Ву:		<u> </u>	
Andy Shaffer, Mayor			
Signed on	day of	, 2021	
STATE OF TEXAS	§		
COUNTY OF MIDLAND	§		
		me on this day of . Inc., a Pennsylvania corporation, on behalf of said	, 2021
		Notary Public in and for the State of Texas	
STATE OF COLORADO	§		
COUNTY OF RIO BLANCO	§		
	~	me on this day of O, on behalf of said municipality.	, 2021
My Commission Expires:			
	Notary Public in	and for the State of Colorado	

2021 Emergency UT/CCITF/CDGF Grant Application

TO: Rio Blanco County Taxing Entities and Districts

RE: UT, CCITF and CDGF Grants (Use Tax, Capital Improvements Trust Fund and County Discretionary Grant Fund)

Grant funds will be available to request from January 1, 2021 - November 15, 2021.

All monies approved expire December 31, 2021!

Applications are available for emergency purposes - they must be for an unforeseen need that was unexpected and requires urgent need of assistance.

The Board of County Commissioners have appropriated 2021 grant funds for emergency purposes. These funds have been allocated in the Commissioner Discretionary Grant Fund (CDGF), County Capital Improvement Trust Fund (CCITF) and Use Tax Fund.

Once your application has been received, you will be contacted for a workshop with the Commissioners to discuss your application. The Board will make any decsion on the funding of the grant at the next available BOCC meeting. You will receive a letter from the Budget/Finance Office after a decision has been made.

If you have any questions, please contact the Budget/Finance Office at (970) 878-9440.

Janae Stanworth

Budget/Finance Director

Name of Agency *
TOWN OF RANGELY

Contact Information *
LISA PIERING TOWN MANAGER

Mailing Address *
209 EAST MAIN STREET
RANGELY
Colorado
81648

Phone Number * 970 675-8476

Email *

Are you seeking grant assistance for an emergency purpose? *

What grant fund are you applying for? *

Use Tax - Grants to support programs that have a governmental connection

What is your taxpayer identification number? * 846000713

Project Title *

RANGELY MICROWAVE

Has this project/need been budget for? *

Amount budgeted for project/need. 23000

Provide a detailed description of the project, the need of the emergency you are requesting funds for and how it will benefit the residents of Rio Blanco County? *

The microwave radio link to Mellon Hill will provide direct connectivity to the DTRS State System for Western Rio Blanco County and redundancy for Eastern Rio Blanco County. Presently Rangely operates as a consolette without a direct connection. Creating the microwave connection will allow Rangely to function independently and serve as a backup to RBC dispatch for redundancy.

Please provide information related to the number of people directly served by this program/project. *

This improvement to the public safety communications will provide a direct Radio Link from Rangely Dispatch to the State system through Mellon Hill which services Western Rio Blanco County and will provide redundancy for Rio Blanco County Dispatch who provides services to Eastern Rio Blanco County. The microwave link will improve operational efficiency and public safety for all of Rio Blanco County.

What is the total operating budget for your organization including revenue, expenditures, and fund reserves? *

	2020 Actual	2021 Estimated
Total Revenue	2,656,891	2,756,375
Total Operating Expenditures	3,045,131	2,852,626
EOY Fund Reserves Total	8,165,231	8,068,980
Uncommitted	6,368,880	6,293,804
Commited	1,796,350	1,775,175

Complete the following information reflecting how much funding you are requesting from Rio Blanco County. *

	Amount
Total Project Amount	23,000.00
Agency Matching Funds	0.00
A. Other Financing Source (Please List Name At Bottom)	6,000.00
	55

B. Other Financing Source (Please List Name At Bottom)	0.00
Grant Funds From RBC	17,000.00

A. Other Financing Source

Pitkin County, Colorado

B. Other Financing Source

What will be the consequences if you do not receive the funding requested in this application?

Without funding Rangely Dispatch and RBC Sherriff's Dispatch will have only a primary connection through the LoBo Tower. We feel strongly that this is not only a priority for Rangely but is for Rio Blanco dispatch and the County as a whole. We will continue to search for grants and or other funding if the grant request is not funded

Have you applied to other agencies for these funds. If so, where did you apply and what is the status of the request? *

The Town of Rangely has a current capital project improving our consolette in the Dispatch Center which has upgraded our equipment and center. We received grants funding this project from Chevron, Rangely District Hospital, Blue Mountain Energy and Western Rio Blanco County 911

Additional Documents/Images

If additional comments are related to a previous question, please include the question description.

Financial information is for the Town of Rangely General Fund. Approximately 78 percent of the reserves are unassigned while the remaining percentage is reserved for emergencies, debt service, maintenance & capital outlay and other misc government funds. I will provide a more updated budget at the commissioner's meeting for the Dispatch improvements that were budgeted for 2021

Date * 07/08/2021

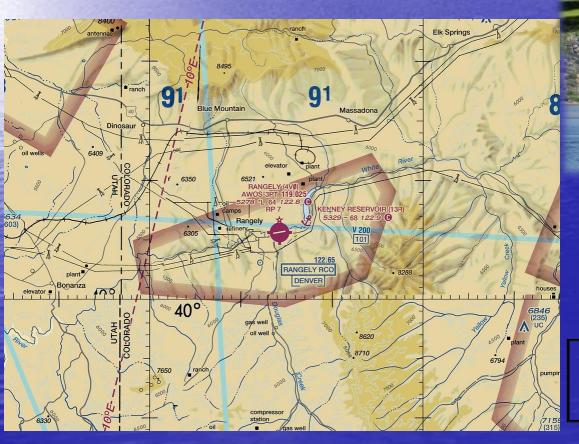
Printed Name * LISA PIERING

Title *
TOWN MANAGER

16 – Informational Items

COLORADO'S Mountain Splash-In RANGELY, CO Kenney Reservoir SPB (13R) July 17, 2021 0800 - 1600

Camping, Food and Drinks, Seaplanes, All Water Activities including boating, fishing, and swimming.



Admission: FREE Open to All

N 40° 6′ 54", W 108°42′ 39"

Contact Information: Ray Hawkins ray@soaringhawk.com, 303-710-2497



Aerial BINGO CONTEST

All Aircraft May Participate (Sea & Land) All Event Participants are Eligible Tennis Balls (Bombs) are Available for \$5 Donation Each

Honored Guests: Al Vanden Brink, Manager, RBWCD

Bus Transportation To/From 4V0 Courtesy of the Northwestern CC

RANGELY REGIONAL LIBRARY SUMMER READING


CARNIVAL

July 27th at 10:00 am

In Town Square

There will be booths with fun games, cotton candy, snow cones, pony rides and fun prizes.

Turn in reading slips by July 16th



Veteran Mobile Extra Stop!

Beginning in August the Mobile VA Medical Unit will be coming TWICE a month every other month in addition to their regular stop on the third Tuesday and Wednesday every month.

They will still be stationed outside of the Rangely Chamber Office.

255 East Main Street Rangely, CO 81648

Thank You for Making the VA Mobile Medical Unit a success!!!

We will be adding another stop to this location. Starting in August we will come the 1st Tuesday and Wednesday every other month in addition to our regular stop the 3rd Tuesday and Wednesday every month.

For more information about the VA Mobile Medical Unit please call 970-242-0731 ext 1426

To make an appointment please call 866-206-6415 option 2

CERTIFICATE OF APPRECIATION

Oil Springs Fire June-July 2021

Lisa Piering

Your efforts significantly contributed to the success of our mission.



Ron Bollier, Incident Commander Great Basin Incident Management Team 3





Colorado Independent Redistricting Commissions Staff

1580 Logan Street, Suite 430 Denver, CO 80203 303-866-2652

colorado.redistricting2020@state.co.us

MEMORANDUM

June 23, 2021

TO: Members of the Colorado Independent Congressional Redistricting Commission

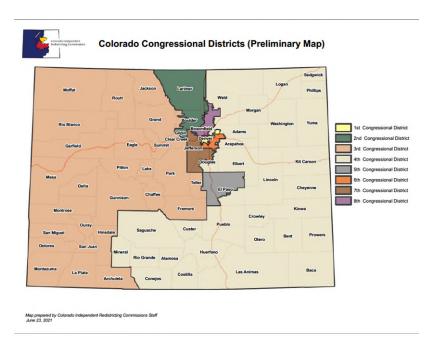
FROM: Colorado Independent Redistricting Commissions Staff

SUBJECT: Preliminary Congressional Plan

Summary

This memorandum and attachments provide context and information about the preliminary congressional redistricting map (preliminary plan) submitted by the Colorado Independent Congressional Redistricting Commission's (commission) nonpartisan commission staff (staff) on June 23, 2021.

Plan



Attachment A provides detailed maps of the preliminary plan.

Data Overview

The commission approved a data set to allow staff to prepare the preliminary plan. Because the U.S. Census Bureau will not release the official redistricting data until August 2021, the commission decided that proceeding with preliminary data gives the commission the best chance of completing their work and receiving valuable feedback without delaying the 2022 election calendar.

Staff created the data set using data from the Colorado State Demography Office and using the recently released state resident population from the U.S. Census Bureau as a benchmark. The state resident population, as released by the U.S. Census Bureau, is 5,773,714. The preliminary data comes from the U.S. Census Bureau's American Community Survey and state population forecasts, and the data's distribution is based on the U.S. Census Bureau's Master Address File.

Staff prepared the preliminary plan using 2010 census blocks. This means the geometry used in the preliminary plan does not align exactly with the 2020 census blocks that will be used for the final maps. When the U.S. Census Bureau releases the full block-level redistricting data in August, staff will prepare maps for the commission using this final data on 2020 census blocks.

Constitutional Requirements

Section 44.3 of Article V of the Colorado Constitution requires the commission to adopt a redistricting plan that satisfies several criteria. These criteria are addressed below.

1. Precise Mathematical Population Equality

The Colorado Constitution requires the commission to make "a good-faith effort to achieve precise mathematical population equality between districts." Mathematical population equality is also required by article XIV, section 2 of the U.S. Constitution, which states that "[r]epresentatives shall be apportioned among the several states according to their respective numbers. . . ." The Supreme Court of the United States has held that the language in article XIV, section 2 of the U.S. Constitution, means that congressional districts in the same state must be as nearly equal in population as practicable. Therefore, the preliminary plan must come as close as possible to achieving equal population among the districts. The commission must justify any variance in population in the proposed congressional districts, no matter how small.

Per the 2020 decennial census, Colorado has a population of 5,773,714 and was allotted a total of eight congressional districts. Thus, the target population of each proposed Colorado congressional district in the preliminary plan is 721,714.⁵

The preliminary plan achieves as close to "precise mathematical population equality" as possible. The total population of Colorado does not divide evenly into eight congressional

¹ "In adopting a congressional redistricting plan, the commission shall... [m]ake a good-faith effort to achieve precise mathematical population equality between districts, justifying each variance, no matter how small, as required by the constitution of the United States." Colo. Const. art. V, § 44.3 (1)(a). Mathematical population equality is more commonly known as the one-person, one-vote principle.

² U.S. Const. art. XIV, § 2.

³ Wesberry v. Sanders, 376 U.S. 1, 18 (1964).

⁴ Colo. Const. art. V, § 44.3 (1)(a).

⁵ 721,714 is referred to as the "target population" of each Colorado congressional district. The degree by which any district's population varies from the target population is referred to as a district's "deviation".

districts. Therefore, the proposed congressional districts in the preliminary plan cannot all meet the target population. However, the largest deviation from the target population in any district is one person. Attachment B provides a population summary of the eight proposed congressional districts in the preliminary plan.

2. Contiguity

Congressional districts must be contiguous.⁶ This means that all parts of a district must be connected, and it must be possible to travel to all parts of a district without ever leaving it.⁷ The preliminary plan achieves contiguity because the entire area of each individual proposed congressional district is connected.

3. Voting Rights Act

The Colorado Constitution requires the commission to comply with the Voting Rights Act (VRA) in creating a congressional redistricting plan.⁸ The VRA prohibits a state from enacting a redistricting plan that "results in a denial or abridgement of the right of any citizen of the United States to vote on account of race or color' or because a person is 'a member of a language minority group." "Denial or abridgement" has been defined to include any procedure, including redistricting, that diminishes the ability of any citizen to elect their preferred candidate on account of race, color, or membership in a language minority. ¹⁰

Section 2 of the VRA is the section that would most likely apply to redistricting in Colorado.¹¹ A violation of Section 2 may be established if:

based on the totality of circumstances, it is shown that the political processes leading to nomination or election in the State or political subdivision are not equally open to participation by members of ... [a racial, color, or language minority class] ... in that its members have less opportunity than other members of the electorate to participate in the political process and to elect representatives of their choice.¹²

Staff considered the VRA in drafting the preliminary plan. The Supreme Court of the United States found in *Thornburg v. Gingles* that three preconditions to a VRA Section 2 violation must be met to state a claim.¹³ "First, the minority group must be able to demonstrate that it is sufficiently large and geographically compact to constitute a majority in a single-member district."¹⁴ Staff is not certain that it is possible to draw a district where a minority group "is sufficiently large and geographically compact to constitute a majority."¹⁵ However, for purposes of this analysis, staff assumes that the first precondition is satisfied.

- 3 -

⁶ "Districts must be composed of contiguous geographic areas". Colo. Const. Art. V, § 44.3 (1)(a).

⁷ Redistricting Law 2020, National Conference of State Legislatures 2020 ed., pg. 77.

⁸ "Comply with the federal 'Voting Rights Act of 1965', 52 U.S.C. sec. 50301, as amended." Colo. Const. art. V, § 44.3 (1)(b). The federal "Voting Rights Act of 1965" was recodified and moved. The citation in the Colorado Constitution is incorrect. Section 2 of the VRA is now 52 U.S.C. 10301.

⁹ 52 U.S.C. § 10301 (a); see also, Redistricting Law 2020, pg. 15 (internal citations omitted).

¹⁰ 52 U.S.C. § 10301 (b); see also, Whitaker, L. Paige, "Congressional redistricting and the Voting Rights Act: A legal overview," Congressional Research Service, p. 2, https://fas.org/sgp/crs/misc/R42482.pdf.

¹¹ Either a party cannot use the other sections of the Voting Rights Act as the basis of a claim against redistricting in Colorado or those sections most likely would not like apply in Colorado due to historical precedent. *See, Redistricting Law 2020*, pp. 43-44. ¹² 52 U.S.C. § 10301 (b).

¹³ Thornburg v. Gingles, 478 U.S. 30, 50-51 (1986).

¹⁴ *Id.* At 50. For purposes of this analysis, the minority group must be 50% or more of the citizen voting age population. *Bartlett v. Strickland*, 556 U.S. 1, 27 (2009).

¹⁵ Gingles, 478 U.S. at 50.

The second precondition is that the minority group "show that it is politically cohesive." ¹⁶ Such a showing would require that a VRA expert examine the voting patterns of the minority group. Even without this expert examination, staff assumes that the second precondition is met for the purposes of this analysis.

The third and final precondition is that the "the minority must be able to demonstrate that the white majority votes sufficiently as a bloc to enable it... to defeat the minority's preferred candidate." Such a showing would require that a VRA expert analyze whether the majority voted as a bloc enabling it to defeat preferred minority candidates. Staff examined the area in which a potential minority majority district could be drawn. This potential district would include large areas of Denver, eastern Jefferson County, and western Adams County and Arapahoe County. All three of those areas have elected Democratic congressional representatives. Hence, staff does not believe that the majority is defeating the minorities' candidates of choice. Furthermore, courts have interpreted the Equal Protection Clause of the 14th Amendment of the U.S. Constitution as prohibiting drawing districts predominately on the basis of race, unless compliance with the VRA is required. 18

Attachment B provides information about race and ethnicity within each proposed congressional district in the preliminary plan.

4. Communities of Interest

The Colorado Constitution requires the commission, as much as is reasonably possible, to preserve whole "communities of interest." The constitution defines "community of interest" as "any group in Colorado that shares one or more substantial interests that may be the subject of federal legislative action, is composed of a reasonably proximate population, and thus should be considered for inclusion within a single district for purposes of ensuring its fair and effective representation." The constitution provides examples of shared public policy concerns, including those of:

- agricultural areas;
- education issues:
- employment issues;
- environmental issues;
- industrial areas;
- public health issues;
- rural areas;
- trade areas;
- transportation issues;
- urban areas:
- water needs and supplies; and
- issues of demonstrable regional significance.²¹

In defining communities of interest, the constitution states that groups that "may comprise a community of interest include racial, ethnic, and language minority groups," but do not

17 Id

¹⁶ *Id.*

¹⁸ Bethune-Hill v. Virginia State Bd. Of Elections, 137 S. Ct. 788 (2017).

¹⁹ "As much as is reasonably possible, the commission's plan must preserve whole communities of interest." Colo. Const. art. V, § 44.3 (2)(a).

²⁰ Colo. Const. art. V, § 44 (3)(b)(l).

²¹ Colo. Const. art. V, § 44 (3)(b)(II).

include groups with "relationships with political parties, incumbents, or political candidates."²²

Staff received approximately 900 public comments between March 12, 2021, and June 13, 2021, many of which address communities of interest. Attachment C summarizes the public comments that staff received and considered in drawing the preliminary plan.

5. Political Subdivisions

The Colorado Constitution requires the commission, as much as is reasonably possible, to preserve "whole political subdivisions, such as counties, cities, and towns."²³

The only counties that staff split into separate proposed congressional districts in the preliminary plan are the more populous counties along the Front Range. Boulder County has the smallest population of any county split into multiple proposed congressional districts by the preliminary plan, and Boulder County contains over 300,000 people.

Some cities and towns are in multiple counties. Generally, staff tried to keep these cities and towns in a single proposed congressional district, even if that meant splitting a county into multiple congressional districts. Staff did not keep such cities and towns in single congressional districts, at the expense of dividing counties into multiple proposed congressional districts, in two circumstances.

The first instance is where a portion of a city or town contains no population in a county. Cities and towns that are in multiple counties and have no population in at least one of the counties in which they are situated include Superior and Central City.

The second instance is where the majority of a city or town is situated in one county and there is a portion of the city or town that contains a very small population situated in a different county. Keeping such a city or town whole would require a county clerk to create a precinct composed of just that small population of the city or town in the county. It is possible that such a small precinct would not allow the votes cast in such precincts to be kept private. Examples of cities and towns situated in one county with portions of the city or town containing a very small population situated in a different county include Green Mountain Falls that has a population of only 28 persons in Teller County, Bow Mar that has a population of 277 people in Jefferson County, and Littleton that has a population of 28 people in Jefferson County.

Attachment D shows the counties, cities, and towns included in each congressional district, and notes those that staff split in the preliminary plan.

6. Compactness

The Colorado Constitution requires the commission to create districts that are as "compact as is reasonably possible" and staff considered compactness in drafting the preliminary plan.²⁴ There are various mathematical formulas for comparing compactness.

²² Colo. Const. art. V, § 44 (3)(b)(III and IV).

²³ Colo. Const. art. V, § 44 (2)(a).

²⁴ Colo. Const. art. V, § 44.3 (2)(b).

One measure of compactness is the Reock score.²⁵ A Reock score measures the compactness of a district by comparing the area of a district to the area of the smallest possible circle that could enclose the district's geometry. A district's Reock score can fall between zero and one, with a score closer to one indicating a more compact district.

Another measure of compactness is the Polsby-Popper score.²⁶ This score compares the area of the district to the area of a circle with a circumference equal in length to the perimeter of the district. As with a Reock Score, a Polsby-Popper score can fall between zero and one, with a score closer to one indicating a more compact district.

Staff chose to use both the Reock score and the Polsby-Popper score to analyze each district's compactness in the preliminary plan. Attachment E provides the Reock and Polsby-Popper scores for each proposed congressional district in the preliminary plan. These scores will be more useful when examining multiple proposed plans.

After attempting to satisfy the requirements that are constitutionally required to be prioritized over compactness, staff drafted a preliminary plan that is "as compact as reasonably possible."²⁷

7. Competitive Districts

The Colorado Constitution requires the commission, having met the requirements described above, "to the extent possible, [to] maximize the number of politically competitive districts." The constitution defines competitiveness for this purpose as "having a reasonable potential for the party affiliation of the district's representative to change at least once between federal decennial censuses." The constitution further specifies that "[c]ompetitiveness may be measured by factors such as a proposed district's past election results, a proposed district's political party registration data, and evidence-based analyses of proposed districts."

For the consideration of a proposed district's past election results, Attachment F provides the results from the 2018 Attorney General's race for each district in the preliminary plan. The 2018 Attorney General's election was the closest statewide election during the most recent non-presidential general election year. The qualities of that election make it a helpful election in measuring the competitiveness of the proposed districts in the preliminary plan because it is the most competitive recent race with statewide voting data.

For a proposed district's political party registration, Attachment F provides voter registration data for each district in the preliminary plan.

Due to the preliminary nature of the data staff used to draft the preliminary plan and the fact that the competitiveness of districts has the lowest constitutional priority of the factors that must be considered in drafting the preliminary plan, staff did not prioritize the competitiveness of the districts in the preliminary plan.

²⁵ Stephen Ansolabehere & Maxwell Palmer, *A Two-Hundred Year Statistical History of the Gerrymander*, Ohio State Law Journal, vol. 77, no. 4 (2016), 741-762.

²⁶ Id.

²⁷ Colo. Const. art. V, § 44.3 (2)(b).

²⁸ "Thereafter, the commission shall, to the extent possible, maximize the number of politically competitive districts." Colo. Const. art. V § 44.3 (3)(a)

²⁹ Colo. Const. art. V, § 44.3 (3)(d).

³⁰ *Id.*

Attachments

The following attachments report on various aspects of the preliminary plan. They are explained in more detail above.

Attachment A – Preliminary Plan Maps Attachment B – Population Summary & Race and Ethnicity

Attachment C – Public Comments on Communities of Interest

Attachment D – Counties, Cities, and Towns Attachment E – Compactness

Attachment F – Election Results & Voter Registration

Lisa Piering

Subject: FW: Rio Blanco County COVID update 7.5.21

Attachments: Weekly Report Card 7.5.21.pdf

COVID-19 Weekly Update, Monday 7/5/21:

Total Cases to Date: 665

Meeker Active: 17 Rangely Active: 4

Current Hospitalized RBC: 1 Total Hospitalized: 50 School District Meeker: 0 School District Rangely: 0

Deaths: 4

Vaccination:

VACCINE IS NOW AVAILABLE TO THE GENERAL PUBLIC 12 and up in Rio Blanco County by appointment. Please call to schedule first dose or booster in Meeker or Rangely:

Meeker: (970) 878-9520 Rangely: (970) 878-9525

Pfizer will be used for those under the age of 18. Please use the following form to sign up:

RBC Pfizer Vaccine Interest Form 12-17

*Pioneers Medical Center is offering the Johnson and Johnson vaccine for a limited time. Please call (970) 878-4014 to schedule an appointment.

Testing:

Please be advised that testing for COVID-19 is recommended for all symptomatic individuals (please see cdc website for list of symptoms), and all individuals who are exposed to a known case. If you have no symptoms, but have been exposed, it is advised to test 5-7 days after your last known exposure, or as soon as possible after you begin to develop symptoms.

In Rio Blanco County, free antigen and/or molecular testing is available by *appointment* for all citizens at both Meeker and Rangely Public Health. We also perform travel and pre-surgical testing.

Meeker: (970) 878-9520 Rangely: (970) 878-9525

--

Alice C. Harvey, MSN BSN RN

Rio Blanco County Director of Public Health and Environment

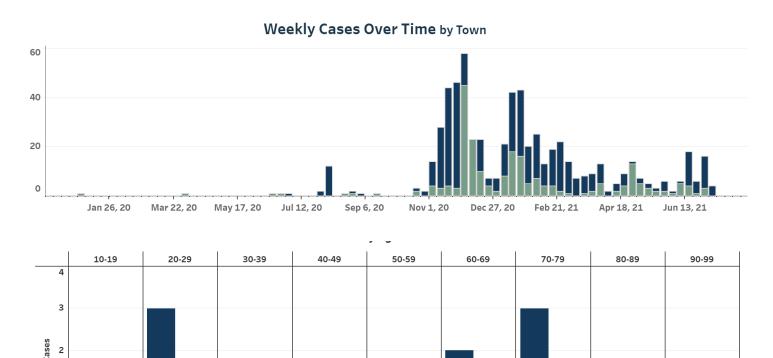
Confidentiality Statement

This message and any attachments are confidential and intended solely for the use of the individual or entity to which it is addressed. The information contained herein may include protected or otherwise privileged

Rio Blanco County COVID-19 Metrics, 6/28-7/4:

New Reported Cases: 16 New Hospitalizations: 3

Weekly Snapshot as of July 5th, 2021:



1

EPI summary: Rio Blanco County now has twelve confirmed cases of the delta variant B.1.617.2., with the expectation that this is now the dominant strain prevalent in our communities. We have identified a total of four vaccine breakthrough cases, with only one experiencing severe symptoms. Vaccination rates remain low overall, with a total of 23 *newly* vaccinated individuals county wide last week.

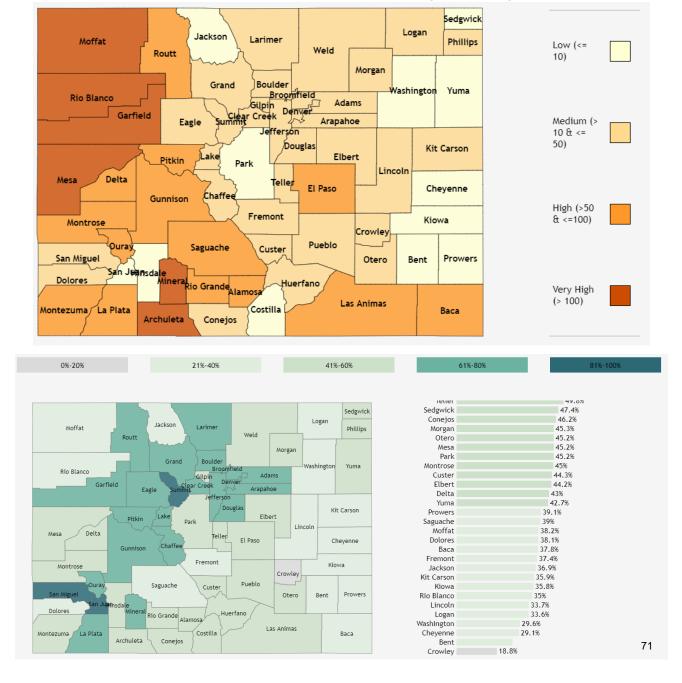
^{*}Age breakdown of newly reported cases

Immunizations 7.5.21

We are working with local hospitals and the state immunization database to collect the most accurate, real time vaccine statistics for our county. Some numbers are estimates based on reporting delays. Current stats:

- Total vaccinations through RBC public health: 3,174 (~1,731 first dose, ~1,443 booster)
- Total vaccinations reported by healthcare facilities: 620 (335 first dose, 285 booster)
- Total patients vaccinated with at least one dose in RBC (reported as of 7.5.21): 2,066
- Approximate percent of eligible population vaccinated with at least one dose (now 12 and up):
 35%

New cases per 100,000 compared to percent vaccinated by CO county.



Congratulations to all 38 winners of the 2021 APGA Safety Contest! These public natural gas systems highlight the dedication of APGA members to maintaining the highest safety standard within their system and their communities.

Among the winning systems, the **Town of Rangely Gas**, **CO**, will be receiving an award for meeting the criteria to win the safety contest five years in a row. In addition, **City of Fort Morgan**, **CO** will be receiving an award for meeting that criteria ten years in a row.

These are remarkable achievements and serve the entire industry by exemplifying what it means to set and maintain high performance and safety standards.



APGA Safety Contest Winners For Calendar Year 2020

Group A ≤ 8,000 Hours	Group B 8,001 – 18,000 Hours	Group C 18,001 – 38,000 Hours	Group D 38,001 – 70,000 Hours	Group E Over 70,000 Hours
Winning Systems	Winning Systems	Winning Systems	Winning Systems	Winning Systems
Town of Rangely Gas, CO	City of Vernon Public Utilities, CA City of Fort Morgan, CO City of Americus Natural Gas Department, GA City of Orange City, IA Hawarden Municipal Utilities, IA City of Ellensburg, WA	Scottsboro Water, Sewer & Gas Board, AL City of Covington, GA City of Moultrie, GA City of Winder Natural Gas Department, GA Coon Rapids Municipal Utilities, IA Owatonna Public Utilities, MN Borough of Chambersburg, PA	Decatur Utilities, AL Interior Gas Utility, AK Smyrna Natural Gas System, FL Henderson Municipal Gas, KY Easton Utilities, MD Austin Utilities, MN City of Wilson - Wilson Energy, NC Chester County Natural Gas Authority, SC Orangeburg Department of Public Utilities, SC Paris-Henry County Public Utility District, TN City of Boerne, TX	Clarke-Mobile Counties Gas District, AL City of Mesa, AZ City of Tallahassee Gas Utility, FL Lake Apopka Natural Gas District, FL City of Lawrenceville, GA Midwest Energy Inc., KS City Utilities of Springfield, MO Greenville Utilities Commission, NC Metropolitan Utilities District, NE City of Hamilton, OH York County Natural Gas Authority, SC Jefferson-Cocke County Utility District, TN Middle Tennessee Natural Gas, TN
5 YEAR AWARD WINNER: Town of Rangely Gas, CO 10 YEAR AWARD WINNER: City of Fort Morgan, CO		it's a natural		

This year, the Senate Appropriations Committee is accepting Congressionally Directed Spending requests. The Senate Appropriations Committee will consider senators' requests while writing the annual spending bill. Projects listed here represent those that have been submitted as of July 1st and are not guaranteed to be funded. All projects are listed in alphabetical order by location. Between now and July 23rd, this page will be updated as additional subcommittee submissions are made.

Senate Energy and Water Development Appropriations Subcommittee

Listed in alphabetical order by location

CDS financial certification letter

Recipient: Army Corps of Engineers

Project Purpose: Funding would support the Pre-Construction Engineering and Design (PED) process for this ecosystem restoration and flood risk mitigation project. The overall objective is to restore the wetland, riparian, and aquatic habitat on the South Platte River and associated tributaries, including the vegetation of banks, removal of invasive species, resumption of bird migration, and more.

Project Location: Denver, CO **Amount Requested:** \$4,000,000

Recipient: City of Durango

Project Purpose: Providing physical and logistical separation of the city SCADA network, which serves water and wastewater plants, from the city business networks. Enhancing monitoring, log collection, authentication, alerting, firewall access, and more.

Project Location: Durango, CO **Amount Requested:** \$106,000

Recipient: Eagle County Government

Project Purpose: Improving safety and energy efficiency in mobile homes for low-income families. The program conducts a comprehensive energy audit of the applicant's mobile home, followed by weatherization improvements.

Project Location: Eagle County, CO **Amount Requested:** \$1,200,000

Recipient: Southern Ute Indian Tribe

Project purpose: The purpose of the Enhanced Outcrop Methane Capture project is to capture, on a sustainable basis, approximately 290,000 tons of CO2 equivalent per year and convert it to a usable commodity. This is methane that currently escapes naturally from the coal outcrop into the air. The project will install infrastructure to capture the methane prior to it escaping.

Project Location: Ignacio, CO **Amount Requested:** \$2,500,000

Recipient: Town of Rangely

Project Purpose: Installation of Cogency solar power technology at three facilities in Rangely, CO (Water Treatment Plant, Wastewater Treatment Plant, and Recreation Center).

Solar installation would make all three facilities energy self-sufficient.

Project Location: Rangely, CO **Amount Requested: \$5,800,000**

Recipient: Community Office for Resource Efficiency

Project purpose: Capture and destruction of methane leaking from the Coal Basin mining district above Redstone. Approximately 1.3 million cubic feet of methane are leaking per day. Conversion of methane to CO2 removes its global warming potential and produces liquid water for restoration of nearby riparian areas.

Project Location: Redstone, CO **Amount Requested: \$1,200,000 Recipient:** San Miguel County

Project Purpose: Installation of solar panels at the Coonskin Ridge Communications Tower. The County is taking action to become carbon neutral. Project will use solar to offset 69% of one of their top energy use facilities and save the county money. Installation of solar at the tower would result in 70% of the county's total energy comprising solar

Project Location: Telluride, CO **Amount Requested:** \$334,000

Senate Agriculture, Rural Development, Food and Drug Administration, and Related **Agencies Appropriations Subcommittee**

Listed in alphabetical order by location

CDS financial certification letter

Recipient: Town of Greeley

Project Purpose: Assist communities impacted by the 2020 Cameron Peak and East

Troublesome Fires with burn mitigation to prevent runoff and erosion.

Project Location: Bellvue, CO **Amount Requested:** \$50,000,000 Recipient: Fort Lewis College

Project Purpose: Remodel an existing facility to establish an integrated center for food security. The center will source food from agricultural producers in Southwest Colorado, support SNAP services, and provide free, healthy groceries. The center will be located near two established organizations that support underserved populations.

Project Location: Durango, CO Amount Requested: \$945,000 **Recipient:** Town of Firestone

Project Purpose: Construction of a central park with athletic fields and community recreation center to help address existing unmet public park needs.

Project Location: Firestone, CO **Amount Requested:** \$7,000,000

Recipient: Garfield County

Project Purpose: Connection of broadband and telecommunications colocation facilities located in rural Garfield County with a high-capacity fiber optic network in order to support telemedicine and distance learning services. Colocation facilities will be located in existing government-owned buildings. New fiber optic cable will connect to the Colorado Department of Transportation's existing fiber.

Project Location: Garfield County, CO

Amount Requested: \$1,349,000

Recipient: Sedgwick County Organized Recreation, Inc.

Project Purpose: Replacement of the current 60-year-old pool and pool house with a facility that will provide entertainment, fitness opportunities, and summer employment opportunities.

Project Location: Julesburg, CO **Amount Requested:** \$2,000,000

Recipient: Southwest Colorado Council of Governments

Project Purpose: Development of middle mile broadband between Durango and Pagosa Springs to support telehealth between Pagosa Springs Health Clinic and Mercy Regional Hospital.

Project Location: La Plata County, CO

Amount Requested: \$1,000,000

Recipient: Lake County Board of County Commissioners

Project Purpose: Construction and establishment of the Lake County Community Justice Center project, including community justice programming improvements driven by evidence-based needs mapping.

Project Location: Leadville, CO **Amount Requested:** \$6,500,000

Recipient: Roundhouse Preservation, Inc.

Project Purpose: Remodeling a historic Railroad Roundhouse to house a 350+ occupancy event center, creating economic opportunities that will benefit the county and local businesses.

Project Location: Lincoln County, CO **Amount Requested:** \$1,700,000

Recipient: Montrose Economic Development Corporation

Project Purpose: Renovation of a 250,000 square foot facility to facilitate the preservation of local and regional produce, fruit, and beef. This effort will support a healthy and

regenerative local food system. **Project Location:** Montrose, CO **Amount Requested:** \$1,400,000

Recipient: Montrose County

Project Purpose: Renovation of the historic Montrose County Courthouse to support local

economic development.

Project Location: Montrose, CO **Amount Requested:** \$11,035,000 **Recipient:** City of Steamboat Springs

Project Purpose: Support the design and construction of a four-bay fire station in downtown Steamboat Springs. The current downtown fire station is undersized and cannot

accommodate the needed fire apparatus, nor does it contain enough space to accommodate

a fully staffed station.

Project Location: Steamboat Springs, CO

Amount Requested: \$3,500,000

Recipient: City of Trinidad

Project Purpose: Construction of a combined fire station and regional fire/emergency training facility serving an expansive area of mostly rural farmland and state wildlife areas.

Project Location: Trinidad, CO **Amount Requested:** \$18,000,000

Recipient: Wellington Fire Protection District

Project Purpose: Construction of a combined fire station and regional fire/emergency training facility serving an expansive area of mostly rural farmland and state wildlife areas.

Project Location: Wellington, CO **Amount Requested:** \$3,850,000

Senate Commerce, Justice, Science, and Related Agencies Appropriations **Subcommittee**

Listed in alphabetical order by location

CDS financial certification letter

Recipient: City of Boulder

Project purpose: The Crisis Intervention Response Initiative (CIRI) builds upon the existing Crisis Intervention Response Team (CIRT): 4 licensed behavioral health clinicians

who respond with police officers to calls involving behavioral health issues.

Project Location: Boulder, CO **Amount Requested:** \$255,000

Recipient: University of Colorado Boulder

Project purpose: Funding to modernize and expand laboratories at JILA, the University of

Colorado's joint research institute with NIST. JILA requires modern facilities and

infrastructure to continue leading research into quantum technologies.

Project Location: Boulder, CO **Amount Requested:** \$13,600,000 **Recipient:** City and County of Denver

Project purpose: Establishment of a program that involves pairing two officers with a member of a community or faith-based organization to perform foot patrols in locations

where data indicates chronic incidences of violent crime are most prevalent.

Project Location: Denver, CO **Amount Requested:** \$122,000

Recipient: City and County of Denver

Project purpose: The Youth Crisis Response Team (YCRT) will create a full-time, dedicated response team that will work directly with Denver Public Schools (DPS), all agencies within the Denver Department of Public Safety, Denver Human Services, and an increasing number of community and public agencies that are involved with youth-focused services across the City and County.

Project Location: Denver, CO **Amount Requested:** \$384,000

Recipient: Denver Police Department

Project purpose: Development of a full-time, social worker-focused response collaboration that builds on, and enhances, work within DPD and the city. Outreach case coordinators will work to increase the number of connections to individuals for supportive community and public agencies across the City and County.

Project Location: Denver, CO **Amount Requested:** \$244,000

Recipient: Counterterrorism Education Learning Lab

Project purpose: Funding will help update the Counterterrorism Education Learning Lab's existing CAP curriculum to speak to the current threat environment and deploy it on an online platform to make it more readily available throughout the state.

Project Location: Denver, CO **Amount Requested:** \$987,000

Recipient: Colorado State University

Project purpose: The recently-established Soil Carbon Solutions Center will provide breakthrough research and development of new technologies for promoting soil carbon sequestration, yielding co-benefits of low-cost CO2 removal and improved soil health.

Project Location: Fort Collins CO **Amount Requested:** \$1,000,000

Recipient: Summit County Government

Project purpose: Construction of a search and rescue training and vehicle storage facility that will provide training and storage for the sheriff's special operations group and the non-profit volunteer Summit County Rescue Group.

Project Location: Summit County, CO

Amount Requested: \$3,000,000

Recipient: City of Thornton

Project purpose: This project will provide software and simulation tools to provide officers with close-to-real-life scenario-based training, as well as enhance de-escalation

training for police officers.

Project Location: Thornton, CO **Amount Requested:** \$125,000 **Recipient:** Ute Mountain Ute Tribe

Project purpose: This project will provide software and simulation tools to provide officers with close-to-real-life scenario-based training, as well as enhance de-escalation

training for police officers.

Project Location: Towaoc, CO **Amount Requested:** \$784,000

Senate Military Construction, Veterans Affairs, and Related Agencies Appropriations Subcommittee

Listed in alphabetical order by location

CDS financial certification letter

Recipient: United States Air Force Academy

Project purpose: Construction of an approximately 1,200 plot expansion to the existing USAFA cemetery. Work includes clearing land, grading, landscaping, irrigation, plot markers, and extending roadways for vehicle circulation.

Project Location: Colorado Springs, CO

Amount Requested: \$5,500,000

Recipient: United States Air Force Academy

Project purpose: Construction of a 7,538 SM, 126-room, 252-person multi-story

dormitory for Prep School cadets.

Project Location: Colorado Springs, CO

Amount Requested: \$49,000,000



From: Boozell - DOLA, Katherine <katherine.boozell@state.co.us>

Sent: Tuesday, July 6, 2021 12:54 PM

Subject: Introducing Dana Hlavac - Northwest Regional Manager as of July 26, 2021

I wanted to share some great news with you. Mr. Dana Hlavac will be starting as DOLA's new Northwestern Regional Manager on July 26th!

He served as a Captain in the United States Army and subsequently operated his own two state law practices, served as a Deputy and Assistant District Attorney as well as a Chief Public Defender in Southeastern Colorado, before transitioning into government management. As a government manager he has served as a Development Services Administrator, Deputy County Manager, City Manager, Interim Finance Director, Interim Budget Manager, and Court Administrator for the City of Las Vegas (NV) Municipal Court.

Mr. Hlavac has served as an Advisory Council Regional Representative for the National Criminal Justice Association, is a Credentialed Manager with the International City/County Management Association as well as a Certified Public Manager and has served on several statewide legislative joint study committees in addition to being an authorized government lobbyist for a decade.

Dana received an undergraduate degree in social geography from Syracuse University and a Juris Doctorate from the University of Denver. He has also attended advanced certification programs in government administration at Arizona State University and the University of Arizona in addition to attending the Senior Executives in State and Local Government program at the John F. Kennedy School of Government at Harvard University.

He is married with three adult children and enjoys movies, golf, racquetball and home improvement projects in his spare time.

We will begin scheduling travel with Dana and we look forward to getting him to your communities to meet you. Please continue to reach out to me and your interim regional manager over the next few months as we work to bring Dana up to speed on the work you all are doing.

Greg Winkler - Interim Regional Manager (Rio Blanco, Moffat and Garfield) greg.winkler@state.co.us

Thank you,

Katherine Boozell

Regional Assistant | Field Team



(C) 970.473.4947 | Fruita, CO 81521 <u>katherine.boozell@state.co.us</u> | <u>www.colorado.gov/dola</u> <u>EIAF | CDGB | REDI | CVRF</u>



July 6, 2021

Colorado Water Conservation Board of Directors 1313 Sherman Street, Room 718 Denver, Colorado 80203

RE: Colorado Drought Contingency Plan - Demand Management

Dear Honored Member of the Colorado Water Conservation Board of Directors

The Rio Blanco Water Conservancy District (RBWCD) would like to say it is a pleasure to provide comment on Demand Management however recognizing our present state of drought and continued aridification this is proving to push a level of conversation not many are fully prepared for nor comfortable with. There is more gratifying task we all would rather be doing in our water world but here we are today in our drought-stricken region formulating a plan for a better tomorrow. Evidently all of us were chosen in one fashion or another to be part of this crucial topic in preparation for our future generation's water security. Changing times for sure.

The winds of change are upon us, and we recognize the need for adaption to our changing environment. Being such, the RBWCD believes it is imperative for the CWCB to understand the function of the White River Basin with respect to Drought Contingency Planning (DCP) - Demand Management (DM). We believe no other Colorado water basin in our great state functions as we do nor has done so for such an extend period.

Our White River community is cultivated around areas of alluvial gravel deposits that have been washed out from the Flat Tops and high desert plains over the millennium recharged by snow, rains, and flood irrigation. The combination of these is what keeps the water available for our community needs. With the reduction in snowpack and seasonal rains not to forget increased temperatures, this has impacted our ability to put water to full beneficial use due to the lack of directly available supply from the stream or retiming of water while also reducing the alluvium storage.



Under normal years with average precipitation, flood irrigation plays an immense role "topping-off" our White River alluvial aquifers but with the loss of direct flows and seasonal precipitation less water is available to be applied shorting the alluvial aquifer storage not to forget the natural recharge occurrence which our White River basin is dependent upon. Once the alluvium is full water eventually migrates back to the stream as return flows for other later in the season beneficial water reuse. Typical return flow season is from late summer to late winter months.

For DM discussion purposes, the White River basin has: 2 municipalities, Meeker (ground water supply) and Rangely (direct diversion surface water supply) supporting a population of about 6,400 citizens; limited industry that continues to be sequestered; recreation; and agriculture. A DM program imposed upon the municipalities will have limited conserved consumptive use with the small population, industrial water use is an incredibly small quantity, recreation is non-consumptive, so that leaves agriculture to take care of the lion's share of water for a White River DM program. As the DM program is rolling out with uncertain side boards, we must presume any Conserved Consumptive Use will be primarily sacrificed by agriculture which is the life blood of our basin hydrology. Take away or restrict flood irrigation and we eat away at the primary drought insurance policy of our community and stream ecology shorting alluvial recharge and return flows, which has been encountered during previous drought-stricken years.

Unlike other Colorado basin's, the White River is void of any real storage for drought or contingency protections hence part of the purpose and need for RBWCD along Yellow Jacket Water Conservancy District, Town of Rangely, and Rio Blanco County to aggressively push for Wolf Creek Reservoir. Our community is progressing with our Drought Contingency Plan that includes physical storage because we understand the vulnerability to our present system and how storage provides water user flexibility. White River constituents currently face an imminent municipal, agricultural, environmental, and economic catastrophe without a resilient water supply then add DM on top of our already tasked and limited water resources? The picture is grim for our community to say the very least. What happens to our towns if there is over conservation as part of a DM program and our water supply is eliminated or injuriously reduced due to the dry up of agriculture or another DM alternative? Where do we turn to then to carry us through these water short times? Critical storage is not here yet and as DM is evolving there will become more need and reliance upon storage. We ask, what are the states



plans to carry our district water needs through when water is already past the state line as part of a state Drought Contingency Plan and basins lack critical components for drought resiliency?

By keeping water in the stream and out of our alluvium by reducing flood irrigation what affect will this have upon stream ecology or the threatened and endangers fishes that reside here later in the season with reduced alluvium storage and return flows? What happens to the considerable investments made for the protection and recovery of our threatened and endangered species or recreational fishery species? Modeling completed for the White River demonstrates low to no stream flow risk to be very real.

Proponents for a DM program express climate change as a purpose and need for such a program yet are they taking into consideration the impacts to drying areas up removing green belts from playing a roll in carbon sequestration and the associated atmospheric cooling these areas provide? Perhaps in place of drying areas up we should be wetting areas using the plants and soils for what they have to offer. How does a browned pasture or field aid or play into a warming climate? Are we treating a symptom as opposed to implementing part of a cure by not wetting and activating these carbon bioreactors?

Part of the DM discussion includes conserved water to be stored downstream in Lake Powell. The district finds this approach unique since once the water has exited Colorado the multiple beneficial uses of our precious resource are no longer possible to Colorado water users. Has the state completed a Cost/Benefit analysis quantifying the benefits to our state by keeping the conserved consumptive use within our boarders? Our analysis has shown the financial benefits keeping water within our basin with the short list detailing; increased economic diversity, healthier municipalities, greater agriculture security, more recreation, stronger healthier stream ecology, and increased carbon sequestration. The White River, while not having formal representation to the DM framework development, is unaware of any attempt by the state to quantify such an analysis. Seeing this, the RWBCD recommends the state quantify these benefits as part of the DM process in a truly representative, open, and transparent means without prejudice including entities or individuals having a truly vested stake in any DM program. This includes entities statutorily created for water conservation such as water conservancy and conservation districts who have additional concepts for DM yet not part of the conversation.



"The Colorado Water Conservation Board's mission is to conserve, develop, protect, and manage Colorado's water for present and future generations." We understand and agree with this complex mission also realizing the state has a legal obligation to meet the Colorado River Compact. Not a simple task. In the instance of DCP and DM is the state truly looking for the wellbeing of our White River community? We see DM evolving around continued or expanded trans-mountain diversions, restrict less-developed basins/regions, and benefit the lower Colorado River basin states all of which is elated to in the DM Framework.

Through a public process created by HOUSE BILL 05-1177 "COLORADO WATER FOR THE 21ST CENTURY ACT" the Yampa-White-Green Basin Round Table unanimously created seven (7) Principles specific to Demands Management. The RBWCD believes these principles are important and MUST be an essential part of any DM program. The principles are: https://drive.google.com/file/d/1YpIQhFCnzzK5FgZ5mQO0Eo8Y19kmDak6/view

- 1. Preservation of Quality of Life in the Y/W/G River Basin: Any DM program must preserve and enhance all aspects of quality of life in our basin, including agriculture, local communities, and local economies, while protecting municipal delivery, addressing environmental needs as well as recreational water use, and offering locally-accepted methods to reduce consumptive use without injury.
- 2. Equity of Responsibility and Opportunity: A DM program must be structured to ensure that no river basin nor single water user group (i.e, Ag, M&I) bears a disproportionate share of DM responsibility, and to provide opportunities for all water right holders to participate on a reasonably-equitable basis. To ensure equity, some form of inter-basin apportionment is required.
- 3. Guided Market: The State of Colorado should establish a marketplace for DM water transactions that is equitable and transparent.
- 4. Rural Communities: Any DM program must evaluate and address all impacts that could result to rural communities, including negative economic, cultural, or social impacts.
- 5. Recreation and Environment: Any DM program must consider/analyze its impacts on environmental and recreational needs, including those resulting from changes in water supply and/or timing of flows. Any DM program should strive to benefit, and must not adversely impact, environmental and recreational water uses and their contributions to local economies.
- 6. Compensation for Value of Water Conserved: Any DM program must fairly compensate participants. Compensation should be based on all economic impacts to the participant and not solely on the loss of income from the crop or product not produced.



7. Trans-Mountain Diversions (TMDs): Basins which benefit from water diverted from the Upper Colorado River must be considered as part of the CRS, with applicable DM responsibilities and opportunities, and subject to equitable apportionment for DM purposes. Any DM program must prohibit trans-mountain diverters from purchasing Western Slope water to meet a DM responsibility.

The Rio Blanco Water Conservancy District unequivocally believes in water conservation and the overlaying rationale for DM but we question the looming injury such a program will have to our basin water users. We continue progressing our locally driven drought planning efforts that includes considerable water conservation imploring upon the CWCB and other state water agencies part of the DM development framework to keep the intricacies and lack of drought resiliency of our White River community in mind as the states DCP evolves. We must reiterate, significant desire to participate in a DM type program is evident in our White River basin however, we lack critical tools necessary for drought and over conservation resiliency. Basin storage is a vital component of our drought planning and must be part of any successful DM program.

Thank you for the opportunity to provide comment.

Wade Cox Board President Rio Blanco Water Conservancy District

Wade Klist

